

In accordance with Drought Plan guidance, this statement certifies that Yorkshire Water's Drought Plan has been reviewed by our security team. Some information has been redacted or edited in this published version for reasons of national security.

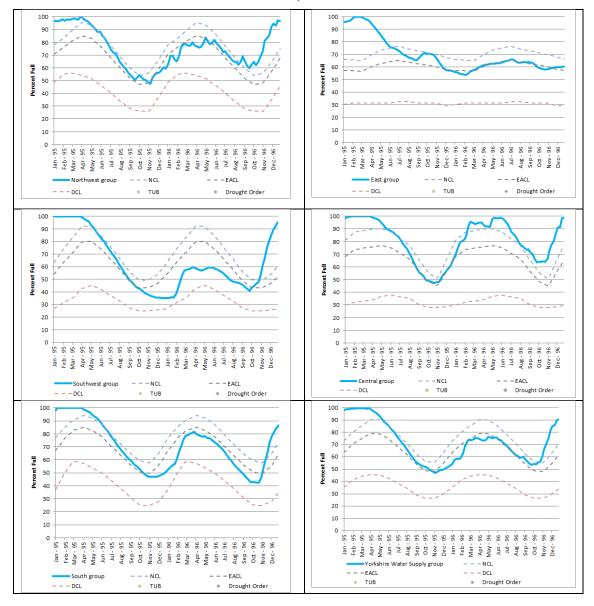
CONTENTS PAGE

Append	Example control curves plus scenario lines	4		
Арре	1.1: Drought Planning in Weekly Water Situation Report: 1995-96 baseline scenario 1300MI/d deman	nd 4		
Appe dema	1.2: Drought Planning in Weekly Water Situation Report: 1929 one season drought scenario at 1460N	ЛI/d 6		
Appe dema	1.3: Drought Planning in Weekly Water Situation Report: 1929 one season drought scenario at 1380 N	ΜΙ/d 10		
Арре	1.4: Drought planning in Weekly Water Situation Report: 2 year drought at 1460MI/d demand	12		
Арре	1.5: Drought planning in Weekly Water Situation Report: Two year drought at 1380Ml/d demand	16		
Appe 1996	1.6: Drought planning in Weekly Water Situation Report: Three-year drought at 1460MI/d demand (1 6)	.995- 18		
Арре	1.7: Drought response surfaces	23		
Append	Drought Plan Direction 2016	25		
Append	Drought management actions	27		
Арре	3.1: Demand-side drought management actions	27		
Phas	Prior to implementation of Temporary Use Bans	27		
Phas	Prior to drought order for restrictions of non-essential use	29		
Phas	Emergency drought orders	31		
Арре	3.2: Drought permit and order application process	34		
Арре	3.3: Water use restrictions in a drought	38		
Append	Temporary use ban consultations	43		
Drou 2010	Plan 2013 customer research on new restrictions introduced by the Flood and Water Management A	Act 43		
Futu	tions for managing customer demand for water White paper prepared for Yorkshire Water by Lond	on		
	s 2018	44		
Cons	r reactions and attitudes towards temporary use bans (TUBs)	44		
Append	Supply-side drought management actions	47		
Append	Habitats Regulations Assessment	1		
Introdu		1		
Approa		4		
HRA Sc	ng Results	13		
Conclus	of HRA Screening: Final Drought Plan 2019	88		
Annex	ormation to Inform the Appropriate Assessment	90		
Potenti	otential impacts of the North Yorkshire Groundwater increased abstraction Drought Option 94			

Geology	97
Hydrogeology	97
Potential impacts of the River Aire Abstraction Drought Option	100
Potential Impact on SPA designated features	102
Appendix 7: Example company drought management structure	106
Appendix 8: Drought Communications Plan	107
Introduction	107
Traffic light campaign – data and weather triggered approach	107
Communications objectives	107
Target Audience	107
Key messages	108
Communications plan	113

Appendix 1 Example control curves plus scenario lines

Appendix 1.1: Drought Planning in Weekly Water Situation Report: 1995-96 baseline scenario 1300Ml/d demand



Commentary

Regional stocks cross Environment Agency consultation line in November 1995, triggering company CRMT and liaison with the Environment Agency. The South West area abstractions would have been reduced in summer 1995 when stocks fell faster in that area than others, and the area would have been supported by grid transfers.

The figure in Appendix 1.1 shows the predicted reservoir storage under a repeat of 1995-1996 inflows at an average annual demand of 1300Ml/d, with a dry year monthly demand profile. The simulation shows no temporary use bans as our service has improved since 1995-1996. In practice,



during 1995-1996 we had drought orders throughout the region. The improved service, compared to the actual situation in 1995-1996, is due to the significant investment in leakage control and the grid network that we have made in the last 20 years. This scenario shows no temporary use bans as it is based on the entire 1995-1996 period, and the start of 1995 was relatively wet. The scenario shown in Figure 2.2, with forecasts for 1995-1996 inflows starting in May 2017 shows temporary use bans because the start of 2017, was far drier than the start of 1995.

When January 1995-December 1996 inflows is repeated at a higher annual average demand of 1380Ml/d, temporary use bans are triggered. Since 2004 annual average demands have ranged from 1210Ml/d to 1317Ml/d, with an average of 1275Ml/d, so a 1380Mld annual average demand represents a high demand scenario.

The 1995-1996 event is the only two-year drought we have in our period of record. Rainfall totals for the 20 month period from March 1995 to October 1996 are just 67 per cent of the long-term average. This equates to a return period of about 1 in 500 to 1 in 1000 years. However, because the drought was preceded by and followed by relatively wet periods, if the entire two years 1995 and 1996 are analysed, the 80 per cent rainfall in this period has a return period of only 1 in 20 years. This highlights the problems associated with the use of return period statistics in drought situations.

Scenario

Demand:1300MI/d

Inflows: Jan 1995-December 1996

Return periods of regional rainfall (based on Tabony Tables)

March 1995-October 1996- 1000 year return period (67% average, 20 months)

Jan 1995-dec 1996- 24 months, 82% LTA, 20 year return period

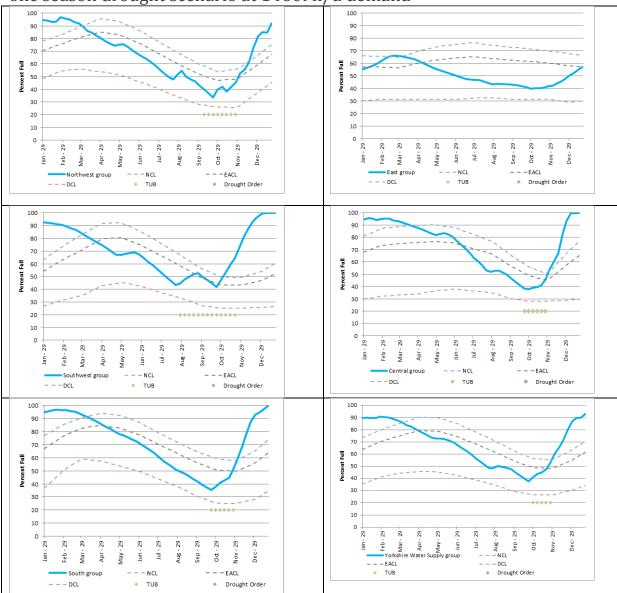
Analysis of minimum inflows: Generalised Pareto Distribution (GPD) of 18 months ending in August 60% of average year, Return period approximately 1 in 100 to 1 in 200 years.

Timeline

Trigger	Date	Actions
	May 1995	Usual summer conservation campaign commenced.
Regional NCL crossed	June 1995	Reservoir abstractions reduced and rivers maximised.
EA trigger crossed in SW and central group	September 1995	South west area supported by grid transfers. Increased leakage control Increased voluntary water efficiency media communications
EA trigger crossed in regional group	November 1995	CRMT meet to implement Water Supply Escalation Plan EA liaison commenced
Temporary Use Bans Triggered	None	

Drought Orders None

Appendix 1.2: Drought Planning in Weekly Water Situation Report: 1929 one season drought scenario at 1460Ml/d demand



Commentary

In this scenario the EA trigger is crossed in April, and at this stage we would have started meetings with the Environment Agency and started our CRMT as part of our water supply escalation plan. We would implement our summer water efficiency program starting in May. TUBs are triggered in one area in July and in a further three areas in September. With the July threshold crossed, and further thresholds forecast to be crossed in late September, we would have begun preparation of our temporary use ban adverts in August, and advertised them in September. At the same time, we would have started to consult the Environment Agency and Natural England on supply side drought options, and begun preparation of our supply side drought permit applications and non-essential use bans. We would have considered imposing temporary use bans in late September, but when



rainfall resulted in the recovery of reservoirs in October we would not have proceeded with our supply side drought permit applications and non-essential use bans.

Scenario:

Demand: 1460 MI/d

Inflows: January to December 1929

Return Period analysis

Feb-September regional rainfall 8 months, 60% LTA- 100 year return period using Tabony Tables.

Analysis of minimum modelled reservoir stocks (deployable output demand)- 38% stocks correspond

to 50-100 year return period. Generalised Pareto Distribution extreme value analysis of lowest stocks.

Analyses for drought response surface 6 month drought ending in August - 50-100 year

return period using Generalised Pareto Distribution extreme value analysis of lowest inflows.

All analysis methods give a return period of 1 in 50-100 years.

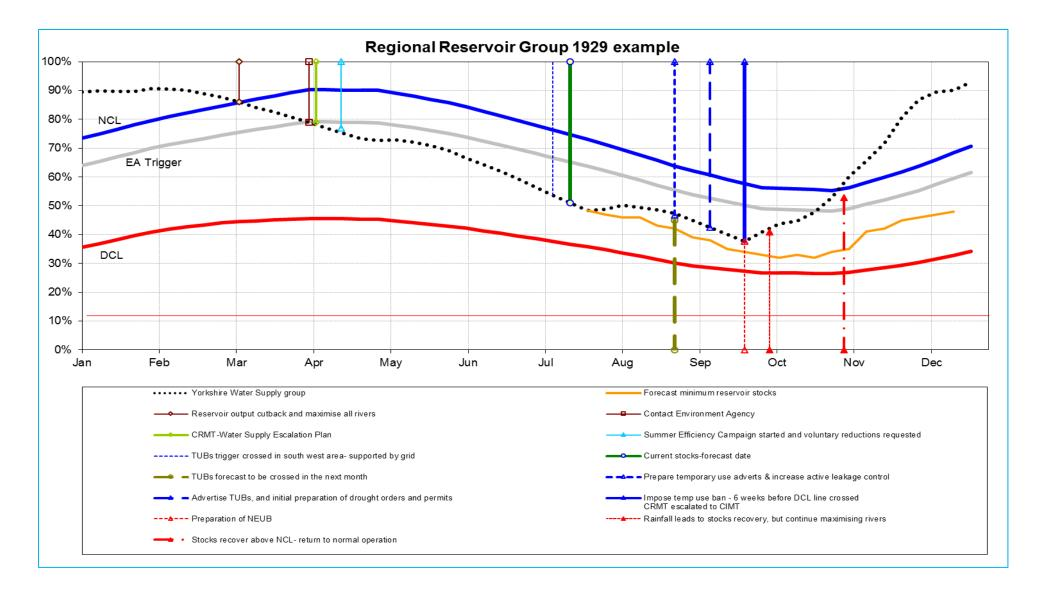
Timeline

Trigger	Date	Actions
Regional NCL crossed	March 1929	Reservoir abstractions reduced and rivers maximised
EA trigger crossed in regional group	April 1929	CRMT instigated EA liaison commenced
	May 1929	Summer efficiency campaign started.
Temporary Use Ban Restriction triggers crossed in South West Reservoir group	July 1929	SW area supported by grid transfers Escalate summer water saving campaign
Temporary Use Ban Restriction triggers forecast to be crossed in next month	August 1929	Preparation of TUBs advertisements. Consultation with EA and NE. Analysis of regional and area rainfall to prove exceptional shortage
Temporary Use Ban Restriction triggers crossed in Central, North West and South Reservoir groups	September 1929	TUBs considered, Initial preparation of non-essential use ban and supply side drought orders and permits
	Mid September 1929	TUBs imposed if weather continues to be hot and dry CRMT escalated to CIMT Prepare non-essential use ban drought orders or permits Prepare compensation reduction drought permits or orders Prepare non-essential use ban drought orders or
		Prepare non-essential use ban drought orders or permits



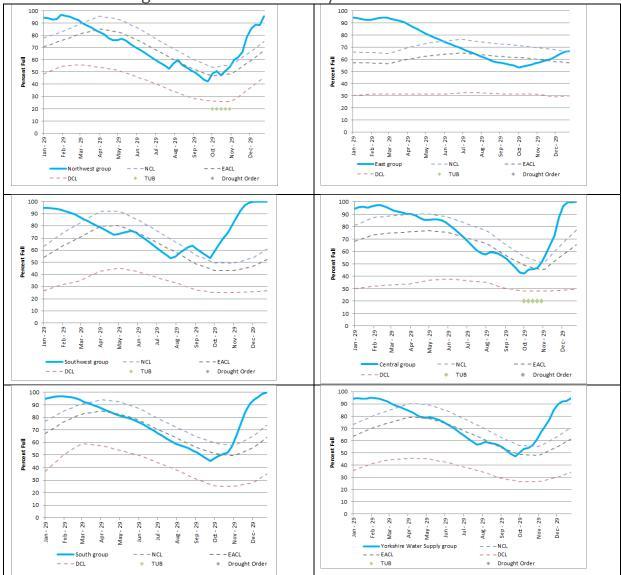
		Prepare increased river abstractions/HOF reduction drought orders
Temporary Use Ban Restriction triggers crossed in Regional Reservoir group Rainfall leads to recovery of reservoir stocks	October 1929	Final preparations to submit supply side drought permits and demand side drought orders for non-essential use bans would have been made, but then significant rainfall occurs. Continue maximising river abstractions until reservoir stocks are above NCL
Reservoir stocks recover above NCL	November 1929	Return to normal operation
Drought Orders	None	

The figure below shows the timeline actions plotted on the graph of regional reservoir stocks. Note that this shows only the regional stocks, but actions triggered by area stocks are also shown to aid understanding of how we would have acted during this event.





Appendix 1.3: Drought Planning in Weekly Water Situation Report: 1929 one season drought scenario at 1380 Ml/d demand



Commentary

This scenario uses the 1929 inflows, but with a high realistic annual average demand of 1380Ml/d instead of the Deployable output demand of 1460Ml/d. TUBs are triggered in 2 areas, but none are implemented.

Timeline

Scenario:

Demand: 1380 MI/d

Inflows: January to December 1929

Return Period analysis

Feb-September regional rainfall 8 months, 60% LTA- 100 year return period using Tabony Tables.

Analysis of minimum modelled reservoir stocks (deployable output demand) - 38% stocks correspond

to 50-100 year return period. Generalised Pareto Distribution extreme value analysis of lowest stocks.

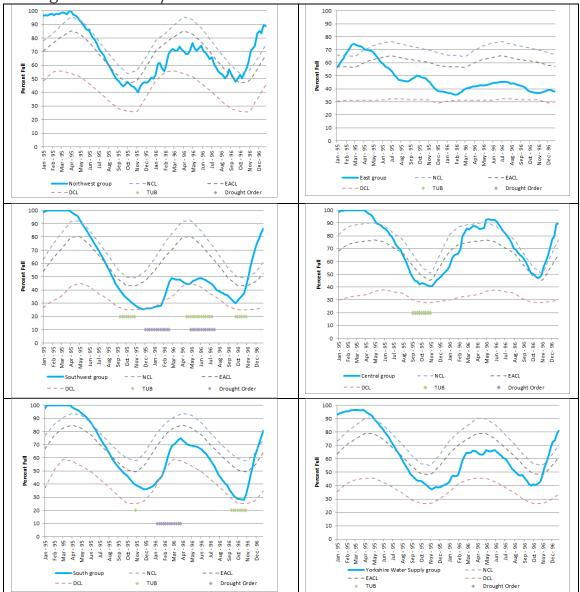
Analyses for drought response surface 6 month drought ending in August - 50-100 year

return period using Generalised Pareto Distribution extreme value analysis of lowest inflows.

All analysis methods give a return period of 1 in 50-100 years.

Trigger	Date	Actions
Regional NCL crossed	March 1929	Reservoir abstractions reduced and rivers maximised
EA trigger crossed in regional group	April 1929	CRMT instigated EA liaison commenced
	May 1929	Summer efficiency campaign started.
Temporary Use Ban Restriction triggers crossed in Central and North West Reservoir group	June-October 1920 September 1929	Scenario modelling carried out. Supplies balanced across region. Rainfall, reservoir stocks and demands monitored. Central and north west area supported by grid transfers Escalate water saving campaign No TUBs imposed as only triggered in 2 areas and managed by support from other areas and river abstractions.
Rainfall leads to recovery of reservoir stocks	October 1929	Rivers still maximised as regional stocks below NCL
Reservoir stocks recover above NCL	November 1929	Return to normal operation
Drought Orders	None	

Appendix 1.4: Drought planning in Weekly Water Situation Report: 2 year drought at 1460Ml/d demand



Commentary

When the Environment Agency trigger line is crossed in July of year 1 we would have started meeting the Environment Agency and convened our water supply escalation plan CRMT. We would also have requested voluntary reductions in demand, and escalated our summer efficiency campaign.

Our modelling shows temporary use bans are triggered in September in the central and south west reservoir groups, with triggers crossed in late October (outside our TUBs season) in our south reservoir group. We would be unlikely to implement temporary use bans at this time as they would have little effect due to the time of year. One of the main reductions in water use due to temporary use bans is garden watering, which is minimal even during a dry winter as it is outside the growing season. Instead we would carefully monitor the situation, and actively promote demand reduction and efficiency measures, and maximise leakage reduction. In line with our normal operating policy, with reservoirs below the NCL we would maximise river abstractions and minimise use of reservoirs

wherever possible. In this situation we would operate to rebalance reservoir stocks as far as possible, and minimise the use of reservoirs in the south and south west. In this situation we would consider applying for winter drought permits to increase annual abstraction limits on rivers if we were likely to exceed our annual limits if abstractions were maximised according to daily limits and relevant river flow thresholds. We may also have applied for winter permits to reduce compensation flows in areas where we were concerned about reservoir recovery and where we thought this would provide a benefit. Prior to applying for these permits we would have prepared environmental reports and liaised the Environment Agency and other relevant stakeholders.

If no winter permits had been applied for, over the winter period, if minimal winter refill had occurred, we would prepare our advertisements for temporary use bans and our applications for compensation reductions drought permits, including the preparation of environmental reports and liaison with Natural England and Environment Agency. Temporary use bans would be advertised in March of year 2, and implemented by April, coinciding with the start of the growing season. With the slight recovery of reservoir stocks over the winter period, we would have continued to monitor the situation, and applied for non-essential use bans and supply side drought permits or orders in May of year 2, with a view to implementing them by the start of July. During this time, we would have been continuously reassessing the situation and would have been performing scenario modelling, and with a repeat of 1929 inflows from March 1996, regional reservoir stocks would have been forecast to fall below the DCL at the start of July 1996.

During the summer of year 2 when we were applying for supply-side drought permits and non-essential use bans we would also be carrying out environmental assessments required for our long-term drought options, and assessing which options would be the most beneficial with respect to our current water resources position, as well as which were best in terms of the environment.

This scenario is based on our 1995/96 inflows, and its position on the DRS is shown as being on the border of having stocks below the DCL for the 18 month duration ending in August. In reality, the 1995/96 drought continued until October. It should also be noted that the DRS is for only the regional reservoir group, whereas the drought actions we have described relate to both regional and area groups. We manage our resources to balance stocks across the region as much as possible, so believe the regional DRS does offer an accurate reflection of our drought risk.

Scenario:

Demand: 1460MI/d Inflows 1995-96

Rainfall analyses using Tabony Tables - March 1995-October 1996- 1000 year return period

(67% average, 20 months)

Jan 1995-dec 1996- 24 months, 82% LTA, 20 year return period

April 1995-September 1996 analysis of rainfall data using Gringorten plotting position gives

Return period of 1:240 years (used in WRMP19 Table 10 links with this Drought Plan)

Analysis of minimum inflows (for Drought Response Surface), 18 month drought ending in

August, 60% of LTA, return period of 1 in 100 to 1 in 200 years

Data analyses give return periods of between 1 in 20 and 1 in 1000 years. We have chosen to use 1

in 240 years, as used in our WRMP19.

Timeline

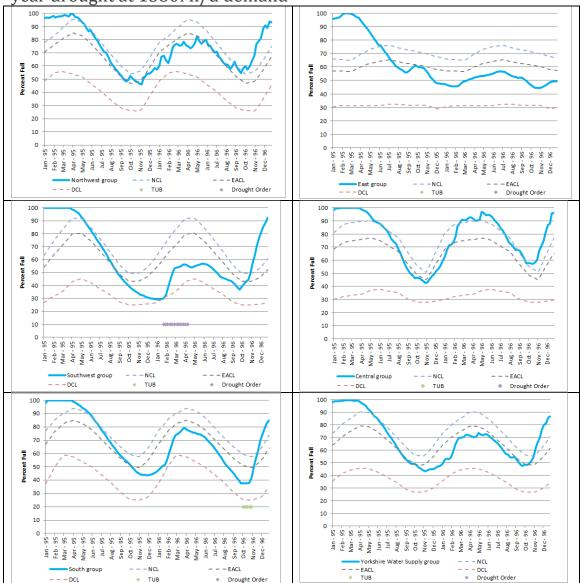
Trigger	Date	Actions
---------	------	---------

Regional NCL crossed	May 1995	Reservoir abstractions reduced and rivers maximised Summer efficiency campaign started.
EA trigger crossed in regional group	July 1995	CRMT instigated EA liaison commenced Analysis to determine exceptional shortage of rainfall commenced.
TUBs triggers forecast to be crossed in September in 2 areas.	August 1995	Increase leakage management Increase water saving awareness campaigns Increased efficiency measures Continue to monitor the situation carefully. Continue rainfall analyses. Prepare TUBS advertisements
Temporary Use Ban Restriction triggers crossed in Central and southwest Reservoir groups	September 1995	South, Central and South West areas continue to be supported by grid transfers
Temporary Use Ban Restriction trigger crossed for 1 week only in South reservoir group Drought Control Line forecast to be crossed in December/January in South and South West Rainfall analysis shows high return period event.	October 1995	Continue with: Increased leakage management Increased water saving awareness campaigns Increased efficiency measures Monitor water resources position Continue with preparation of demand side drought permits/orders to restrict non essential use, Environmental Assessment Reports and supply side drought order/permit applications TUBS not applied for as outside the growing season and benefit limited at this time of year. Consider whether winter permits to reduce compensation flows would benefit reservoir stocks. Consider whether increase in annual licence drought permits would be required.
Lack of winter refill South and south West stocks just hit DCL.	December 1995	In light of very low reservoir stocks, continue with preparation of TUBs advertisements. South, Central and South West area supported by grid transfers.
Limited winter refill, exceptional shortage of rainfall, and scenario modelling using historic inflows predicts triggers being crossed again.	March 1996	With reservoir stocks failing to recover, advertise TUBs. Liaison with EA and NE Initial preparation of demand side drought permits/orders to restrict non-essential use, Environmental Assessment Reports and supply side drought order/permit applications Continue with preparation of demand side drought permits/orders to restrict non-essential use, Environmental Assessment Reports and supply side drought order/permit applications Rainfall and inflow analyses to demonstrate exceptional
	April 1996	shortage of rainfall. TUBS implemented to coincide with start of growing



		season.
		CRMT escalated to CIMT
Scenario modelling (using 1929		Continue to:
inflows) indicates regional stocks falling below DCL in July		Prepare non-essential use ban drought orders or permits
		Prepare compensation reduction drought permits or orders
		Prepare non-essential use ban drought orders or permits
		Prepare increased river abstractions/HOF reduction drought orders
Reservoir stocks start to fall again	May 1996	Submit supply side drought permits (compensation reduction and increased abstraction/HOFs) and demand side drought orders for non-essential use bans.
		Start to discuss long term drought options with EA, NE and other stakeholders.
		Depending on location of drought, identify most beneficial long-term drought options, and prepare environmental assessments.
	July 1996	NEUB and supply side drought permits/orders obtained and implemented.
		Continue investigations and environmental assessment work on long term drought options.
		Liaise with Environment Agency and Natural England.
		Progress plans for long term options abstraction on River Aire, and increase in abstraction on the River Ouse, as flows in the Central and North West areas are healthier than those in the South and South West.
Reservoir stocks start to recover	October 1996	Continue with compensation reduction drought permits and non-essential use bans, but no longer implementing increased abstraction/HOFs drought permits.
Reservoir stocks recover above NCL	November 1996	Return to normal operation

Appendix 1.5: Drought planning in Weekly Water Situation Report: Two year drought at 1380Ml/d demand



Commentary

The same 1995-1996 scenario is shown in Appendix 1.5, but run at an annual average demand of 1380Ml/d. In this scenario, temporary use bans are triggered in the summer of the second year in the South. The DCL is crossed in the winter of the first year in the South West, but no temporary use bans are triggered as this trigger would have been hit during the October to March period, when we do not implement temporary use bans. Had we had a repeat of the 1995-1996 inflows, we would have preserved stocks in the South West by reducing the use of these reservoirs and using alternative supplies, and would not have implemented TUBs, but would have increased our water efficiency and leakage activity.

Scenario:

Demand 1380MI/d

Inflows 1995-96 inflows

Rainfall analyses using Tabony Tables - March 1995-October 1996- 1000 year return period

(67% average, 20 months)

Jan 1995-dec 1996- 24 months, 82% LTA, 20 year return period

April 1995-September 1996 analysis of rainfall data using Gringorten plotting position gives

Return period of 1:240 years (used in WRMP19 Table 10 links with this Drought Plan)

Analysis of minimum inflows (for Drought Response Surface), 18 month drought ending in

August, 60% of LTA, return period of 1 in 100 to 1 in 200 years

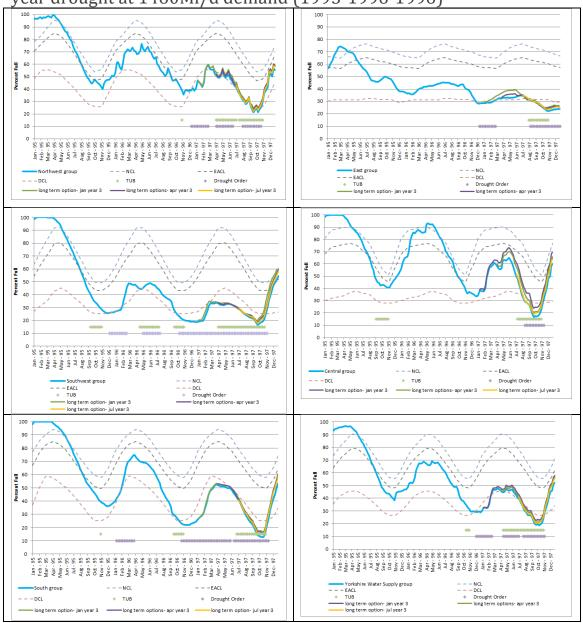
Data analyses give return periods of between 1 in 20 and 1 in 1000 years. We have chosen to use 1

in 240 years, as used in our WRMP19.

Timeline

May 1995	Reservoir abstractions reduced and rivers maximised Summer efficiency campaign started.
July 1995	CRMT instigated EA liaison commenced
December 1995	South West area supported by grid transfers Increase leakage management Increase water saving awareness campaigns Increased efficiency measures
January 1996	Maximise support by grid transfers Increased leakage activity and demand management.
March 1996	Continue increased level of water saving campaigns.
April 1996-July	Situation continuously monitored, analysing reservoir stocks and rainfall. Preparations made for advertising TUBs.
September 1996	No TUBs imposed taken as triggered in only one area. Continue balancing stocks across the region,
October 1996	
November 1996	Return to normal operation
	July 1995 December 1995 January 1996 March 1996 April 1996-July September 1996 October 1996

Appendix 1.6: Drought planning in Weekly Water Situation Report: Threeyear drought at 1460Ml/d demand (1995-1996-1996)







Commentary

This is based on the January 1995 to August 1996 inflows, followed by 80% of September 1995 to December 1996 inflows. This again represents a more extreme position than has been experienced in Yorkshire in our period of record.

In this example, we would have implemented our CRMT water supply escalation plan in July of year 1 when regional reservoir stocks crossed the EA trigger, at the same time as starting liaison with the Environment Agency. In July we would also have escalated our summer water saving campaign, and requested voluntary reductions. Over the summer we would have continually reviewed the situation, and we would have prepared our TUBs advertisements, although as in the 2 year drought in Appendix 1.4, we would be unlikely to have implemented TUBs when they were first triggered in September and October after the TUBs season of year 1.

The drought control line was touched in the December of year 1 in the south west and January 1996 in the south reservoir groups, but in the period when we would not usually implement TUBs. During the winter we would have prepared our adverts for TUBS, and our applications for drought permits and orders to reduce compensation flows. In the spring of year 2, with some recovery, but with reservoir stocks still well below normal, we would have advertised and implemented TUBs, and would start the process of applying for non-essential use bans. In the summer of year 2 we would apply for supple side drought permits to reduce compensation flows, and to increase river abstractions in low flow bands.

During the summer of year 2 when we were applying for supply side drought permits and non-essential use bans we would also be carrying out environmental assessments required for our long term drought options, and assessing which options would be the most beneficial with respect to our current water resources position, as well as which were best in terms of the environment. With the drought ongoing, we would decide which long-term options to implement depending on resource and environmental investigations, and commence the process of construction of long term drought options. Depending on the time taken to construct the long term option, the additional resource would be available sometime during year 3.

We would also assess the need for emergency drought orders from the summer of year 2, and would continually review the requirements (and benefits) of these.

Scenario: 3 year drought

Demand: 1460MI/d

Inflows: January 1995-August 96 inflows followed by 80% of September 1995-December 1996 inflows.

Return Preiod Analyses

Rainfall return period using Tabony Tables: January 1995-August 96 inflows followed by 80% of

September 1995-December 1996, 36 months of 73%LTA, >1000 year RP

(Jan 1995-August 96, followed by Sept 95-Dec 96, 36 months, 80% LTA, would have a 100-200 year return period)

Inflow analysis using Generalised Pareto distribution (as described in Drought Response Surface analyses)

Inflows compared to "average" year 1952 Inflows used for the period January 1995-August 96 inflows followed by 80% of September 1995-December 1996, 76% inflows for 36 months. DRS analyses are carried out for 6 month periods ending in August and November, so:

For 30 months June 1995 to August 1996 followed by 80% September 1995- November 1996,

62% of average- 1 in 500 year return period.,

For 30 months March 1995 to August 1996 followed by 80% September 1995- August 1996,

64% of average- over 1 in 1000 year return period.







Timeline		
Trigger	Date	Actions
Regional NCL crossed	May 1995	Reservoir abstractions reduced and rivers maximised Summer efficiency campaign started.
EA trigger crossed in regional group	July 1995	CRMT instigated EA liaison commenced Analysis to determine exceptional shortage of rainfall commenced.
TUBs triggers forecast to be crossed in September in 2 areas.	August 1995	Increase leakage management Increase water saving awareness campaigns Increased efficiency measures Continue to monitor the situation carefully. Continue rainfall analyses. Prepare TUBS advertisements
Temporary Use Ban Restriction triggers crossed in Central and southwest Reservoir groups	September 1995	South, Central and South West areas continue to be supported by grid transfers
Temporary Use Ban Restriction trigger crossed for 1 week only in South reservoir group Drought Control Line forecast to be crossed in December/January in South and South West Rainfall analysis shows high return period event.	October 1995	Continue with: Increased leakage management Increased water saving awareness campaigns Increased efficiency measures Monitor water resources position Continue with preparation of demand side drought permits/orders to restrict non essential use, Environmental Assessment Reports and supply side drought order/permit applications TUBS not applied for as outside the growing season and benefit limited at this time of year.
Lack of winter refill South and south West stocks just hit DCL.	December 1995	In light of very low reservoir stocks, continue with preparation of TUBs advertisements. South, Central and South West area supported by grid transfers.
Limited winter refill, exceptional shortage of rainfall, and scenario modelling using historic inflows predicts triggers being crossed again.	March 1996	With reservoir stocks failing to recover, advertise TUBs. Liaison with EA and NE Initial preparation of demand side drought permits/orders to restrict non essential use, Environmental Assessment Reports and supply side drought order/permit applications Continue with preparation of demand side drought permits/orders to restrict non essential use, Environmental Assessment Reports and supply side drought order/permit applications Rainfall and inflow analyses to demonstrate exceptional shortage of rainfall.
	April 1996	TUBS implemented to coincide with start of growing season. CRMT escalated to CIMT









Scenario modelling (using 1929		Continue to:
inflows) indicates regional stocks		Prepare non-essential use ban drought orders or permits
falling below DCL in July		Prepare compensation reduction drought permits or
		orders
		Prepare non-essential use ban drought orders or permits
		Prepare increased river abstractions/HOF reduction
		drought orders
Reservoir stocks start to fall again	May 1996	Submit supply side drought permits (compensation reduction and increased abstraction/HOFs) and demand side drought orders for non-essential use bans.
		Start to discuss long term drought options with EA, NE and other stakeholders.
		Depending on location of drought, identify most beneficial long term drought options, and prepare environmental assessments.
	July 1996	NEUB and supply side drought permits/orders obtained and implemented.
		Continue investigations and environmental assessment work on long term drought options.
		Liaise with Environment Agency and Natural England.
		Progress plans for long term options abstraction on River Aire, and increase in abstraction on the River Ouse, as flows in the Central and North West areas are healthier than those in the South and South West.
Limited recovery of reservoir stocks	October	Continue maximising rivers when available.
	1996	Prepare for second dry winter
		Continue planning and construction work on long term
		options.
Increased abstraction capacity available at the River Ouse	April 1997	Increased abstraction available from the River Ouse, but pipeline still under construction. We can increase abstraction slightly at the River Ouse and increase treatment there temporarily, allowing water usually supplied from Elvington to be used elsewhere.
Pipeline from the River Ouse complete.	July 1997	Able to use full licence on the River Ouse and transfer to Elvington for treatment.
River Aire abstraction complete,		
Reservoir stocks recover above NCL	January 1998	Return to normal operation

Appendix 1.7: Drought response surfaces

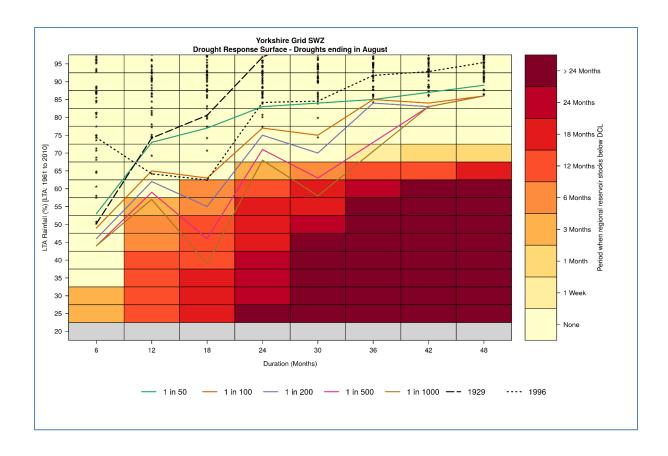
Drought response surfaces have been calculated to provide an indication of the vulnerability of the Yorkshire Water system to droughts of varying magnitudes and durations. To produce the surface shown below and in Figure 2.5 of our Drought Plan, we have run our regional WRAPsim model for an "average" inflow year (1952), with inflows factored to represent a number of drought scenarios ranging from 6 to 48 months in duration, and from 25% to 95% of average inflows. In this example, all droughts end at the end of August, and the model is run for 20 years in total, with a five-year warm up period at the start and average conditions returning after the end of the specified drought duration. For each run, the number of weeks that the regional reservoir group is below the DCL has been recorded.

The inflows for the Yorkshire regional reservoir group have been analysed to determine the return period of historical inflows ending in August. To do this Peak Under Threshold (PuT) analyses have been carried out, selecting the driest 20 periods for each duration during the record starting in 1920, and applying a Generalised Pareto Distribution (GPD) to each duration. The driest 20 periods were selected to ensure that the analyses were for a genuine extreme distribution and not for all values in the period of record. The GPD provided return period inflows for all durations, and these have been plotted on Figure 2.5 of our Drought Plan.

Note that this DRS shows period below our Drought Control Line (DCL), and not the period below level 4 drought restrictions, although the period below both level 4 restrictions and DCL are shown in our final WRMP.

The DRS shown is for droughts ending in August. This means that droughts of 6, 18, 30 and 42 month durations start in March, and droughts of 12, 24, 36 and 48 month durations start in September.

The DRS is constructed using design droughts for fixed flow deficits and durations. The return period analyses carried out are based on our inflow data for these design drought durations, and have been carried out for each duration independently. The return period analyses are therefore reflective of the severity of droughts that have occurred in our record. For example, because we have had an extremely severe 18 month drought, this may appear to be more common than it really is because it is in our period of record and included in our analyses. This is shown by the shape of the lines connecting events of the same return period for different durations-all lines dip significantly at the 18 month duration, because our worst 18 month drought is far lower in terms of average flows than droughts of other durations.









Appendix 2: Drought Plan Direction 2016

The Drought Plan (England) Direction 2016

The Secretary of State, having consulted the Welsh Ministers in relation to Wales(a), makes the following Direction in exercise of the powers conferred by—

- (a) section 37B(11) of the Water Industry Act 1991(b), as applied by section 39B(5) of that Act; and
- (b) section 39B(4)(d) and (9) of that Act(c).

Citation, commencement and application

- 1. —(1) This Direction may be cited as the Drought Plan (England) Direction 2016 and comes into force on 27th July 2016.
 - (2) This Direction applies in relation to a water undertaker whose area is wholly or mainly in England.

Interpretation

2.—(1) In this Direction—

"the Act" means the Water Industry Act 1991;

"drought plan" means the plan which a water undertaker is required to prepare, publish and maintain under section 39B(1) of the Act;

"water undertaker" is to be construed in accordance with section 6 of the Act.

(2) A reference in this Direction to section 37B of the Act is a reference to that section as applied by section 39B(5) of the Act.

Additional matters to be addressed in drought plans

- 3.—(1) A water undertaker, in its drought plan, must address the following matters—
 - (a) the management structure that the water undertaker will put in place during a drought and an explanation of how the management structure will manage, communicate and make decisions during a drought;
 - (b) the magnitude and duration of droughts for which the drought plan has been tested;
 - (c) the permits and approvals that the water undertaker expects to need in order to implement the drought management measures;
 - (d) the discussions that have occurred between the water undertaker and the bodies responsible for granting those permits and approvals and the arrangements for discussions with those bodies during the onset, duration and abatement of all droughts covered by the drought plan;
 - (e) the measures that may be needed to mitigate any adverse effect on the environment resulting from the implementation of a drought management measure;

(a) The functions of the Secretary of State under sections 37B and 39B of the Water Industry Act 1991 are exercisable in relation to Wales only after consultation with the Welsh Ministers (article 5 of, and Schedule 2 to, the National Assembly for Wales (Transfer of Functions) Order 1999 (S.I. 1999/672) ("the Order") and section 162 of, and paragraph 30 of Schedule 11 to, the Government of Wales Act 2006 (c. 32)).

(b) 1991 c.56.

(c) Sections 37B and 39B were inserted into the Water Industry Act 1991 by sections 62 and 63 of the Water Act 2003 (c. 37).

Section 39B was amended by section 28 of the Water Act 2014 (c.21). Functions of the Secretary of State under sections

37B and 39B, in so far as they relate to matters other than the construction or enlargement of reservoirs, were transferred to the National Assembly for Wales in relation to any water undertaker whose area is wholly or mainly in Wales by the Order, article 2: see the entry in Schedule 1, as amended by section 100(2) of the Water Act 2003, for the Water Industry Act 1991. Those functions were subsequently transferred to the Welsh Ministers by virtue of section 162 of, and paragraph 30 of Schedule 11 to, the Government of Wales Act 2006.

- (f) the permits and approvals that the water undertaker expects to need in order to implement those mitigation measures; and
- (g) the compensation that may need to be made as a result of the implementation of a drought management measure.
- (2) In this paragraph—

"compensation" means compensation within the meaning of Schedule 9 to the Water Resources Act 1991(a);

"drought management measure" means a measure mentioned in section 39B(4)(a) or (b) of the Act and set out in the drought plan.

Submitting draft drought plans to the Secretary of State

- 4. Except where the Secretary of State otherwise permits, for the purpose of section 37B(1) of the Act, a water undertaker must send a draft of its drought plan to the Secretary of State as follows—
 - (a) for a first drought plan, within 6 months after the date on which the water undertaker is required to prepare that drought plan; and
 - (b) for a revised drought plan—
 - (i) if section 39B(6)(a) of the Act applies, within 6 months after the date on which the material change of circumstances occurs; and
 - (ii) if section 39B(6)(c) of the Act applies, within 4 years and 3 months after the date on which its drought plan, or its last revised drought plan, is published.

Responding to representations

5. Except where the Secretary of State otherwise permits, a water undertaker must produce the statement required by regulation 4 of the Drought Plan Regulations 2005(b) within 15 weeks after the date on which the water undertaker publishes a draft of its drought plan under section 37B(3)(a) of the

Revocation of the Drought Plan Direction 2011

6. The Drought Plan Direction 2011(c) is revoked in relation to water undertakers whose areas are wholly or mainly in England.

Holly Yates

Deputy Director, Water Services, for and on behalf of the July 2016 Secretary of State for Environment, Food and Rural Affairs

(a) 1991 c.57.

(b) S.I. 2005/1905.

(c) The Drought Plan Direction 2011 came into force on 17th March 2011.









Appendix 3: Drought management actions

Appendix 3.1: Demand-side drought management actions

Phase 1: Prior to implementation of Temporary Use Bans

Option Name	Voluntary water conservation	Increased leakage reduction	Temporary bans on water use
Action description	Encourage domestic and commercial water users to take action to reduce their water use	Implement additional active leakage control beyond annual activity required to meet the current leakage target	Restrictions on use as defined in Code of Practice and Guidance for Water Companies on Water use Restrictions – 2013.
Trigger(s) Or preceding actions	Water conservation is promoted to our customers annual however, activity will be enhanced when reservoir stocks cross Environment Agency trigger line	Dependent on time of year, current leakage level and potential yield benefit	When reservoir stocks within key areas are within 6 weeks of the Drought Control Line.
Demand Saving	6	5	75
(Mld) and how calculated			
Demand Saving	0.5	0.5	5.7
Percentage reduction on peak week demand			
Location	Whole supply area	Whole supply area	Whole supply area
Area affected or whole supply zone			
Implementation timetable (time from trigger to implementation, time of year and duration of actions)	Increased communications with customers will be implemented when the monthly Water Resources Planning Report identifies potential drought in the near future (in advance of demand restrictions)	1 month team recruitment and deployment 1 month to achieve and then maintain continuous and target leakage savings	Typically 2 weeks. However if reservoir stocks are rapidly declining this may be reduced.











Permissions required and constraints Including details of liaison carried out with bodies responsible for giving any permits or approvals	No permissions required. Publicity Campaign approved by Drought Management Team	There would be no change to our leakage policy in terms of response to leaks, however increased night line monitoring will reduce the delay between detection and repair	Evidence of exceptional shortage of rainfall.
Risks associated with option, e.g. effects on the environment, social and economic factors and uncertainties associated with timing, quantity, quality or cost	Increased communications with customers will be implemented as appropriate, when monthly Water Resources Planning Report identifies potential drought in near future (in advance of demand restrictions) Publicity campaigns do not significantly reduce demand to such an extent in order to eliminate further restrictions should a drought persists. However, they do help customers to make decisions about their water use and provide an opportunity for demand reduction. Unfortunately, not all customers respond this way and the wishes of the company to conserve may have an adverse effect, leading to increased night time garden watering.	Leakage reduction measures include: Find and fix reduction Greater number of leakage control teams Increased nightline monitoring Benefits of these are dependent upon feasibility, available resource etc.	Restrictions beneficial in reducing peak demand during summer months. Restrictions will not be implemented during winter months as they would have limited benefit









Phase 2: Prior to drought order for restrictions of non-essential use

Option Name	Voluntary water conservation	Increased leakage reduction	Drought order for restrictions of non- essential use
Action description	Encourage domestic and commercial water users to take action to reduce their water use	Implement additional active leakage control beyond annual activity required to meet the current leakage target	Restrictions on use as defined in Code of Practice and Guidance for Water Companies on Water Use Restrictions – 2013.
Trigger(s) Or preceding actions	Timing and extent of publicity and support to our customers will be dependent on prevailing conditions but will be based on a precautionary approach to ensure that customers are fully aware of the latest situation	Dependent on time of year, current leakage level and potential yield benefit	Implemented when reservoir stocks for corresponding resource group cross below the Drought Control Line
Demand Saving (Mld) and how calculated	Up to 15	5	10
Demand Saving Percentage reduction on peak week demand	1.1	0.5	0.8
Location Area affected or whole supply zone	Whole supply area	Whole supply area	Area affected











Implementation timetable	Increased communications with customers will be implemented when the monthly Water Resources Planning Report identifies potential drought in near future (in advance of demand restrictions)		Preparation period – 2 weeks – prepared prior to advertising Implementation period 5-6 weeks (Advertisement, representation, enquiry, granting) Minimum period of restrictions typically 12 weeks and linked to drought orders that potentially impact on the environment.
Permissions required and constraints Including details of liaison carried out with bodies responsible for giving any permits or approvals	No permissions required. Publicity Campaign approved by Drought Management Team	There would be no change to our leakage policy in terms of response to leaks, however increased night line monitoring will reduce the delay between detection and repair.	Permission DEFRA following application by the company (and public enquiry if necessary) Terms of the Drought Order to be discussed with the Environment Agency.
Risks associated with option, e.g. effects on the environment, social and economic factors and uncertainties associated with timing, quantity, quality or cost	Likely to be greater savings than Phase 1 publicity campaign as customers will be more aware of the dry conditions following implementation of Phase 1 demand-side options and therefore likely to be more responsive.	Leakage reduction measures include: Find and fix reduction Greater number of leakage control teams Increased nightline monitoring Benefits of these are dependent upon feasibility, available resource etc.	











Phase 3: Emergency drought orders

Option Name	Emergency drought order
Action description	Rota cuts/stand pipes
Trigger(s)	Stocks for corresponding resource group enter emergency storage
Or preceding actions	
Demand Saving	0 – 120 MI/d
(Mld) and how calculated	entirely dependent upon extent and practical implementation
Demand Saving	0 – 10 %
Percentage reduction on peak week demand	
Location	Whole supply area
Area affected or whole supply zone	
Implementation timetable	Implemented when reservoir stocks for corresponding resource group enter emergency storage. The time to implement this measure will depend on the extent and success of other drought orders / permits and emergency drought orders. The preparation time will be approximately 4-6 weeks. Implementation time will be approximately 2-4 weeks
Permissions required and constraints	Permission by DEFRA following application by the company (and public inquiry if necessary)
Including details of liaison carried out with bodies responsible for giving any permits or approvals	
Risks associated with option, e.g. effects on the environment, social and economic factors and uncertainties associated with timing, quantity, quality or cost	Estimates based on those provided in 1995 – Risks are that Rota cuts and Standpipe use is impracticable and that they will never be implemented for public health, social, economic and political reasons











Water saving through demand side drought management actions

We have estimated potential water saving from both activity within our control and resulting from external factors during a drought. Some of these estimates are based on observed water saving during the drought of 1995/96. Other values are based on estimated savings presented in the Code of Practice for Water Companies on Water Use Restrictions - 2013 (UKWIR, 2013).

Potential demand reduction through voluntary conservation have been based on current water efficiency activity and estimated savings, increased to reflect an enhanced communication campaign and provision of water efficient devices and information to customers as a drought develops.

However, each drought is associated with a unique pattern of events and the effect of future water efficiency campaigns and restrictions will not necessarily be the same in future droughts. As observed in Modelling the Impact of Restrictions on Demand During Drought (UKWIR, 2006/07), consumers' response to drought may vary depending on the frequency and severity of future droughts and restrictions on demand.

The report also noted that restrictions are generally part of a sequence of events which combine to influence demand. Therefore, any decrease in demand cannot necessarily be attributed to the restriction itself. The observed impacts of a restriction are a function of all preceding activity such as earlier restrictions imposed, neighbouring water company restrictions, media coverage, awareness campaigns and timing of the implementation of restrictions.

Voluntary water conservation

We currently estimate annual savings in the region of 1.5 - 2MI/d resulting from promotion of water efficiency to domestic customers. Savings are achieved through provision of water saving devices and behavioural change resulting from customer education and information.

In a period of prolonged dry weather this activity will be increased to distribute larger quantities of water saving devices and enhanced communication to customers through use of local media. We will also engage with commercial water users to promote and advise on water efficiency through the Market Operations team.

As a result of this increased activity we estimate water savings would increase from 2 to 6MI/d through voluntary conservation. As the dry weather continues we will accelerate our activity further through promotional events and proactive media engagement to achieve maximum potential water savings of 15MI/d.

Further details of our plans to promote water conservation and engage with customers are given in our Drought Communication Plan in Appendix 9.

This estimate is based on activity with our control. Water saving may be greater because of external influences such as national media and neighbouring water companies imposing temporary use bans. The UKWIR project Modelling the Impact of Restrictions on Demand During Drought (2006/07) looked at the effect of media coverage and neighbouring water company restrictions on resource zones without restrictions. Results for the three resource zones analysed suggested an impact on demand of -5 to -6% for national media and -1.4 to -2.6% reduction in demand resulting from neighbouring company hosepipe bans.

Increased leakage reduction

In addition to enhanced 'find and fix' activity, leakage reduction will be achieved through operation of existing pressure reducing valves (PRVs) on the distribution system. This will reduce the pressure of water within pipes and consequently reduce the volume of water lost through unidentified leaks. However, further reduction of pressure on our system increases the risk of low pressure at customers' taps and increased customer complaints. It is estimated that operation of PRVs without significant impact on customers' water supply could provide water savings of up to 10Ml/d. Previously the maximum water saving through PRV management was estimated to be 12Ml/d. However, plans to significantly reduce leakage by 2025 mean that the estimated impact of further pressure management is reduced.

Temporary use bans

We estimate water savings in the region of 75Ml/d as a result of a temporary use ban. This is a 5.7% reduction in an average dry year demand (DI) of 1310Ml/d, or 7.5% of demand excluding leakage. The majority of this saving (60Ml/d) is due to the ban on hosepipe use for garden watering and washing private vehicles. This is based on observed water savings when a hosepipe ban was imposed in the drought of 1995/96.

We assume small additional water savings resulting from a reduction in water use for washing windows (using a water fed pole), watering plants (in an outdoor pot) and cleaning patios and paths. The total water saving from prohibiting this activity is estimated to be less than 0.75% of average dry year demand (less than 10Ml/d maximum estimated saving).

Water saving as a result of all other activity covered by a temporary use ban; such as filling or maintaining a domestic paddling pool, domestic pond or ornamental fountain is estimated to be negligible.

The estimated savings are supported by the results of the report Modelling the Impact of *Restrictions on Demand During Drought* (UKWIR, 2006-07). This report quantifies the impact of restrictions during the drought on 2004-06 in South East England through multiple linear regression modelling. Average reduction in demand (DI minus leakage) during the summer were found to be in the region of 4.5% for unattended hosepipe and sprinkler bans and 7.5% for full hosepipe bans.

Similarly, the report *Quantifying the impact of water company drought measures on water demand* (Environment Agency, 2013) found demand decreased by a maximum of 6.5% prior to a temporary use ban, increasing to a maximum 10% reduction when a ban was imposed during the drought in 2012.

Restriction of non-essential use (Drought Order restrictions)

Estimated potential water saving due to restrictions of non-essential use are based where available on estimated savings and assumptions presented in the *Code of Practice for Water Companies on Water Use Restrictions - 2013* (UKWIR, 2013). The restricted activities assumed to give the largest savings are operating a mechanical vehicle washer, cleaning a window of a non-domestic property and watering outdoor plants on commercial properties. Savings through restricting water use for activities such as cleaning industrial plant, suppressing dust and cleaning any vehicle, boat, aircraft or railway rolling stock are considered to be comparatively insignificant.

We estimate maximum water savings in the region of 10Ml/d as a result of restriction of non-essential use. This is a 0.8% reduction in an average dry year demand (DI) of 1310Ml/d, or 1% of demand excluding leakage.

Appendix 3.2: Drought permit and order application process

This table describes application process for drought permits and orders, including supply-side and demand-side drought orders.

	Drought permit	Drought order
Pre-application	We will notify relevant authorities (such as Defra, the Environment Agency, navigation authorities and Natural England) of our intention to submit a drought permit or order application. We may need to apply for additional consents e.g. navigation authority consent, land drainage consents, an environmental permit, planning permission.	
Submission	Submit to the Environment Agency The application will include; Evidence of eligibility for the application including an explanation of why we need the permit/order and evidence of exceptional shortage of rainfall A description of how we'll use the permit/order, location map(s) and a completed environmental report A draft of the proposed drought permit/order Copies of any written consents relating to the application and any relevant existing abstraction licences and discharge permits Details of demand management activity we've carried out prior to the application.	
Notice	We will send written notification of the application to; The Environment Agency Local authorities responsible for areas affected by the permit/order or with sources in the areas affected The internal drainage boards with sources in the area affected Other water companies and abstractors operating in area affected Organisations protected by a statutory requirement (e.g. for compensation water) that the permit/order suspends or modifies Navigational authorities responsible for any watercourse affected by the order. The notice will; State the effects of the permit Identify the land the application relates to (if the permit authorises the occupation and use of land) State that all relevant maps or plans can be inspected free of charge for a period of 7 days from the date the notice is served	



	Drought permit	Drought order	
	State that objections to the application should be made w	ithin 7 days of the notice being served.	
	 We will advertise drought permit and order applications in one or more local newspapers circulating in the area affected by the permit and in the London Gazette. A complete copy of drought permit or order applications will be made available, free of charge, for inspection by anyone for 7 days from the date it is advertised. It will be made available at each of the following: 		
Advertisement	an appropriate place (such as a local Post Office), no more than 8km by road (or as near as possible in remote areas) from either the point of abstraction or the point of compensation discharge		
	the Yorkshire Water head office in Bradford and the office most local to the relevant area		
	the Environment Agency local office.		
	Objections to be sent to the Environment Agency;	Objections to be sent to Defra;	
	Water Resources Permitting Support Centre Environment Agency Quadrant 2	Secretary of State for the Environment, Food and Rural Affairs Water Supply and Regulation Division	
Ohioationa	99 Parkway Avenue	Area 2C	
Objections	Parkway Business Park	Ergon House Horseferry Road	
	Sheffield	London	
	S9 4WF	SW1P 2AL	
	psc-waterresources@environment-agency.gov.uk	water.resources@defra.gsi.gov.uk	

	Drought permit	Drought order	
	The Environment Agency / Defra will send Yorkshire Water copies of any objections it receives and we will aim to resolve or mitigate the issues and reach an agreement with the objector(s).		
Withdrawal	If we decide to withdraw a drought permit or order application we will; Notify Environment Agency/ Defra by telephone and in writing Send out a press release on the decision to withdraw Notify anyone who objected to the application.		
Decision	On receipt of application the Environment Agency will aim to provide a decision within 12 calendar days of the date of our last advertisement, if no objections are received or all objections are resolved and we have identified the permit application in the Yorkshire Water Drought Plan	Defra will provide a decision on a drought permit application within 28 days if there are no objections are complications. Defra will inform the Environment Agency and anyone who objected.	
If we are not able to resolve objections a hearing or public enquiry will take place. Objectors can give evidence or ask que hearing or public enquiry. If we can provide a full supporting case there's an urgent need for a drought permit or order the State may decide that a hearing or public enquiry shouldn't go ahead. This would only be permitted in extreme cases.		here's an urgent need for a drought permit or order the Secretary of	
Hearing or public enquiry	A hearing can take place any time after the 7-day limit for lodging objections. The Environment Agency will appoint someone to run the hearing, arrange a suitable venue and notify all parties of the date, time and venue. They will usually provide 7 days' notice, though this may be shortened in more urgent cases.	Defra may hold a hearing or enquiry whether or not objections are made. Defra will appoint someone to hold the hearing or enquiry and Yorkshire Water will arrange a venue for the hearing or enquiry and inform interested parties of the date, time and location (hotel, town hall, Yorkshire Water office).	
	The Environment Agency aim to make a decision within 7 calendar days of the receipt of the hearing report, though this period can be longer or shorter.	Defra will make a decision on the drought order and inform Yorkshire Water if the application is successful or not.	

	Drought permit	Drought order	
Successful applications	We will advertise a successful application in the London Gazette and the same local newspaper where we advertised the application. The advertisement will specify where the permit can be inspected, which will be the same places where the application was made available for inspection. Drought permits / orders are valid for up to 6 months and can be extended for a further 6 months.		
Compensation	Any of the following can submit a compensation claim for any loss or damage caused by a drought permit; The owners of the water source associated with the drought permit Anyone with an interest in that source (for example, fishing clubs, navigation clubs, biodiversity groups) Anyone applying for compensation must send Yorkshire Water their claim within 6 months of the expiry of the permit Any disputes about compensation are referred to the Lands Tribunal.		
Extension	this time. The Environment Agency aims to provide a decision on an extension within: • 12 calendar days if there's no hearing		
	 7 calendar days of the receipt of the hearing report if there's a hearing. 	28 calendar days if a hearing or inquiry takes place.	

Appendix 3.3: Water use restrictions in a drought

Temporary use ban categories and exceptions. Source: UKWIR Managing through drought - code of practice and guidance on water use restrictions – 2013.

TUB Category	Statutory Exception	Discretionary Universal Exception (granted by all water companies)	Suggested Discretionary Concessional Exception (granted by individual water companies)	Note
1) Watering a garden using a hosepipe	Using a hosepipe to water a garden for health or safety reasons. NB In this category, the definition of "a garden" includes "an area of grass used for sport or recreation". Therefore it should be noted that watering areas of grass, which are used for sport or recreation, is covered by a Statutory Exception for health & safety only in relation to the active strip/playing area, not the entire ground.	 To Blue Badge holders on the grounds of disability Use of an approved drip or trickle irrigation system fitted with a pressure reducing valve (PRV) and timer 	To customers on the company's Vulnerable Customers List who have mobility issues but are not in possession of a Blue Badge To water newly bought plants for first 14 days To water food crops at domestic premises or private allotments To water newly laid turf for first 28 days	The whole of the sports pitch can still be watered using other methods. Some companies may wish to grant a Discretionary Concessional Exception to allow the use of a hosepipe to water other grassed areas used for sport where there is no health and safety risk.
Cleaning a private motor-vehicle using a hosepipe	A "private motor-vehicle" does not include (1) a public service vehicle, as defined in section 1 of the Public Passenger Vehicles Act 1981(c), and (2) a goods vehicle, as defined in section 192 of the Road Traffic Act 1988(d)	 To Blue Badge holders on the grounds of disability Use of a hosepipe in the course of a business to clean private motor vehicles where this is done as a service to customers 	To customers on the company's Vulnerable Customers List who have mobility issues but are not in possession of a Blue Badge Use of specific low water use apparatus, such as pressure washers	Taxis and minicabs are not considered to be public service vehicles and so are subject to bans ¹ .
3) Watering plants on domestic or other non- commercial premises using a hosepipe	Does not include watering plants that are (1) grown or kept for sale or commercial use, or (2) that are part of a National Plant Collection or temporary garden or flower display.	To Blue Badge holders on the grounds of disability Use of an approved drip or trickle irrigation system fitted with a PRV and timer	To customers on the company's Vulnerable Customers List who have mobility issues but are not in possession of a Blue Badge To water newly-bought plants for first 14 days To water newly laid turf for first 28 days	The water restriction does not apply to the watering of plants that are grown or kept for sale or commercial use by horticultural businesses e.g. plant nurseries etc.
4) Cleaning a private leisure boat using a hosepipe	(1) cleaning any area of a private leisure boat which, except for doors or windows, is enclosed by a roof and walls. (2) Using a hosepipe to clean a private leisure boat for health or safety reasons	 Commercial cleaning Vessels of primary residence Cases where fouling is causing increased fuel consumption Engines designed to be cleaned with a hosepipe. 	To remove graffiti To prevent or control the spread of non-native and/or invasive species	

The position that taxis are not classed as public service vehicles is as follows. The current legislation (Section 76(2)(b) of the Water Industry Act 1991) allows TUB restrictions to be imposed on "private motor vehicles". The definition of a private motor vehicle in the Water Use (Temporary Bans) Order 2010 (Regulation 5) excludes public service vehicles as defined by Section 1 of the Public Passenger Vehicles Act 1981. This definition includes vehicles not adapted to carry more than eight passengers and "used for carrying passengers for hire or reward; ... at separate fares in the course of a business of carrying passengers." Each element of this definition must be satisfied, but (usually) not 3. A taxi, unlike a bus, does not (usually) carry passengers at separate fares. There is a fare for the journey undertaken rather than separate fares for each passenger in the vehicle. Further, in the DfT document (dated November 2011) Public Service Vehicle Operator Licensing Guide for Operators, there is a statement that "separate fares mean an individual payment by each passenger to the driver, conductor or agent of the operator for the journey undertaken," This is not how taxis operate, so they therefore fall within the definition of private motor vehicle in the WIA. Taxis will be licensed by the local authority, but is clear from the DfT guidance that if they don't carry passengers at separate fares, they do not require a PSV licence, because they are not PSVs as defined.













Temporary use ban categories and exceptions (cont.)

TUB Category	Statutory Exception	Discretionary Universal Exception (granted by all water companies)	Suggested Discretionary Concessional Exception (granted by individual water companies)	Note
5) Filling or maintaining a domestic swimming or paddling pool	(1) filling or maintaining a pool where necessary in the course of its construction (2) filling or maintaining a pool using a hand-held container which is filled with water drawn directly from a tap (3) filling or maintaining a pool that is designed, constructed or adapted for use in the course of a programme of medical treatment (4) filling or maintaining a pool that is used for the purpose of decontaminating animals from infections or disease (5) filling or maintaining a pool used in the course of a programme of veterinary treatment (6) filling or maintaining a pool in which fish or other aquatic animals are being reared or kept in captivity	None	Pools with covers used to minimise evaporative losses when not in use Pools with water conservation and/or recycling systems approved by the water company Paddling pools at early stages of a drought Pools that are subject to significant repair and renovation Filling new pools	Hot tubs are not classed as pools Pools with religious significance are not domestic pools Pools used by school pupils for swimming lessons should be excluded: they are covered by Drought Order legislation
6) Drawing water, using a hosepipe, for domestic recreational use	None	None	Pools with covers used to minimise evaporative losses when not in use Pools with water conservation and/or recycling systems approved by the water company	
7) Filling or maintaining a domestic pond using a hosepipe	Filling or maintaining a domestic pond in which fish or other aquatic animals are being reared or kept in captivity	Blue Badge holders on the grounds of disability	To customers on the company's Vulnerable Customers List who have mobility issues but are not in possession of a Blue Badge	Filling and topping up of a pond by fixed and buried pipes is not restricted
8) Filling or maintaining an ornamental fountain	Filling or maintaining an ornamental fountain which is in or near a fish-pond and whose purpose is to supply sufficient oxygen to the water in the pond in order to keep the fish healthy	None	To operate water features with religious significance	









Temporary use ban categories and exceptions (cont.)

TUB Category	Statutory Exception	Discretionary Universal Exception (granted by all water companies)	Suggested Discretionary Concessional Exception (granted by individual water companies)	Note
9) Cleaning walls, or windows, of domestic premises using a hosepipe	Using a hosepipe to clean the walls or windows of domestic premises for health or safety reasons	To Blue Badge holders on the grounds of disability Commercial cleaning	To customers on the company's Vulnerable Customers List who have mobility issues but are not in possession of a Blue Badge For the removal of graffiti Where very low water use technologies are employed and approved by the water company	The use of water-fed poles for window cleaning at height is permitted under the H&S statutory exception The restrictions do not apply where the cleaning apparatus is not connected to mains supply
10) Cleaning paths or patios using a hosepipe	Using a hosepipe to clean paths or patios for health or safety reasons	To Blue Badge holders on the grounds of disability Commercial cleaning	To customers on the company's Vulnerable Customers List who have mobility issues but are not in possession of a Blue Badge For the removal of graffiti Where very low water use technologies are employed and approved by the water company	
11) Cleaning other artificial outdoor surfaces using a hosepipe	Using a hosepipe to clean an artificial outdoor surface for health or safety reasons	To Blue Badge holders on the grounds of disability Commercial cleaning	To customers on the company's Vulnerable Customers List who have mobility issues but are not in possession of a Blue Badge For the removal of graffiti Where very low water use technologies are employed and approved by the water company	The use of water-fed poles for window cleaning at height is permitted under the H&S statutory exception The restrictions do not apply where the cleaning apparatus is not connected to mains supply









Non-essential use drought order categories and exceptions. Source: UKWIR Managing through drought - code of practice and guidance on water use restrictions - 2013.

Drought Order Purpose of Use	Statutory Exception	Discretionary Universal Exception (granted by all water companies)	Suggested Discretionary Concessional Exception (granted by individual water companies)
Purpose 1: watering outdoor plants on commercial premises	The purpose specified does not include watering plants that are: (a) grown or kept for sale or commercial use; or (b) part of a National Plant Collection or temporary garden or flower display	None	Use of an approved drip or trickle irrigation system fitted with a PRV and timer Watering newly-bought plants
Purpose 2: filling or maintaining a non- domestic swimming or paddling pool	The purpose does not include: (a) filling or maintaining a pool that is open to the public; (b) filling or maintaining a pool where necessary in the course of its construction; (c) filling or maintaining a pool using a hand-held container which is filled with water drawn directly from a tap; (d) filling or maintaining a pool that is designed, constructed or adapted for use in the course of a programme of medical treatment; (e) filling or maintaining a pool that is used for the purpose of decontaminating animals from infections or disease; (f) filling or maintaining a pool that is used in the course of a programme of veterinary treatment; (g) filling or maintaining a pool in which fish or other aquatic animals are being reared or kept in captivity; (h) filling or maintaining a pool that is for use by pupils of a school for school swimming lessons. Note that a pool is not open to the public if it may only be used by paying members of an affiliated club or organisation.	None	 Swimming pools serving industrial training if considered justified Swimming pools with covers; Pools with religious significance; Pools fitted with approved water conservation or recycling systems Pools that are subject to significant repair and renovation
Purpose 3: filling or maintaining a pond	The purpose does not include: (a) filling or maintaining a pond in which fish or other aquatic animals are being reared or kept in captivity (b) filling or maintaining a pond using a hand-held container which is filled with water drawn directly from a tap	To Blue Badge holders on the grounds of disability	To customers on the company's Vulnerable Customers List who have mobility issues but are not in possession of a Blue Badge
Purpose 4: operating a mechanical vehicle- washer	Operating a mechanical vehicle-washer for health or safety reasons	None	Washers which recycle water and thus use less than 23 litres per wash On biosecurity grounds









Non-essential use drought order categories and exceptions (cont.)

Drought Order Purpose of Use	Statutory Exception	Discretionary Universal Exception (granted by all water companies)	Suggested Discretionary Concessional Exception (granted by individual water companies)
Purpose 5: cleaning any vehicle, boat, aircraft or railway rolling stock	Cleaning any vehicle, boat, aircraft or railway rolling stock for health or safety reasons	None	 Low water use technologies Small businesses whose sole operations are cleaning of vehicles using hosepipes Those using vessels as a primary residence Cases where fouling of hulls causes increased fuel consumption Removal of graffiti To prevent or control the spread of non-native and/or invasive species
Purpose 6: cleaning non- domestic premises	Cleaning of any exterior part of a non-domestic building or a non-domestic wall for health or safety reasons	None	 Small businesses whose sole operations are cleaning of non-domestic buildings using hosepipes; Low water use technologies Removal of graffiti
Purpose 7: cleaning a window of a non-domestic building	Cleaning a window of a non-domestic building using a hosepipe for health or safety reasons	None	Small businesses whose sole operations are cleaning of non- domestic buildings using hosepipes
Purpose 8: cleaning industrial plant	Cleaning industrial plant using a hosepipe for health or safety reasons	None	For the removal of graffiti
Purpose 9: suppressing dust	Suppressing dust using a hosepipe other for health or safety reasons	None	None
Purpose 10: operating cisterns (in unoccupied buildings)	None	None	None

Appendix 4: Temporary use ban consultations

Drought Plan 2013 customer research on new restrictions introduced by the Flood and Water Management Act 2010

Background

For our Drought Plan 2013 we commissioned research to collate the views of our customers on the new restrictions introduced by the Flood and Water Management Act 2010, and detailed in the Water Use (Temporary Bans) Order 2010. This research asked customers how they feel the temporary bans on water use restrictions should be implemented and whether our approach to implementing the demand restrictions is agreeable.

This consultation was on the restriction of use under temporary use bans only and did not include restrictions of non- essential use covered by the Drought Direction 2011.

We consulted with 400 domestic and 50 commercial customers by structured telephone interviews. We also consulted with 12 key stakeholders by telephone interview.

Objectives

The main objectives of the research were to explore attitudes towards:

- The timing of the introduction of the restrictions
- Whether the ordering of the restrictions (priority) is right
- What relative value customers place on the use of a hosepipe for each of the activities
- What exemptions should be granted
- How customers would like to make representations for additional exemptions
- How customers prefer to receive communication on topics of drought and demand restrictions.

Summary of findings

- None of the uses of water listed under the Water Use (Temporary Bans) Order 2010 are of great importance to domestic or business customers
- Most feel that banning watering a garden/plants with a hosepipe or cleaning a private motor vehicle with a hosepipe would have the greatest impact on conserving the region's water.
- The top four uses both domestic and business customers would want to see a ban imposed for are:
 - Cleaning a private leisure boat using a hosepipe
 - Cleaning a private motor vehicle using a hosepipe
 - Filling or maintaining a domestic swimming pool or paddling pool using a hosepipe
 - Watering the garden with a hosepipe
- Domestic and business customers are generally happy to have 1 week's notice or less that a ban is going to be implemented.
- Businesses (depending on their use of water) may need longer with those in the leisure sector or food production amongst those requesting more time.
- It is unlikely that many domestic customers, businesses or stakeholders would object to any restrictions.
- Domestic customers generally feel that exemptions shouldn't be granted.



- Half of the businesses surveyed felt exemptions should be granted, in particular to those customers reliant on water to survive and emergency services.
- Some stakeholders share this opinion with only a minority believing any domestic customers should be exempt.
- Stakeholders would like to be informed well advance of customers with many preferring on-going dialogue with Yorkshire Water as a means of communication.
- Generally, less lead in time is needed to inform customers that the ban is ending.

Future options for managing customer demand for water White paper prepared for Yorkshire Water by London Economics 2018

Consumer reactions and attitudes towards temporary use bans (TUBs)

The London Economics paper on behalf of Yorkshire Water presents evidence on consumers' reactions and attitudes towards TUBs. The evidence on consumer reaction is mostly sourced from qualitative research (e.g. surveys, interviews, focus groups) commissioned by water companies, industry bodies and academic research.

The main reasons for consumer acceptability of these bans involve the perceived seriousness of the situation and how well they believe their water provider is managing water supply (e.g. leakages). If low water supply can be attributed to factors such as severe drought rather than mismanagement, they are more likely to be accepting of a restriction.

Evidence from UK water sector

According to a survey conducted by UKWIR (*Understanding the Impacts of Drought Restrictions*, UKWIR 2013), 68% and 75% of domestic and non-domestic respondents respectively, were aware there was a hosepipe ban in their local area. Less than 1% of domestic respondents could correctly identify all the restricted activities (from a list of 17). These responses are evidence that those affected by the hosepipe ban failed to fully understand what the ban entailed and it seems likely that the impact of this TUB was limited by this lack of understanding.

In 2018 Yorkshire Water also examined consumer reaction by commissioning research with the aim of looking into the acceptability of hosepipe bans to customers¹. Quotes from the research emphasise that the acceptability of a hosepipe ban is linked to a customer's perception of the provider's current water management. If the water company is perceived as responsible and the reason for implementing a ban is a result of a serious shortage customers are more likely to accept a ban.

Further research commissioned by Yorkshire Water² also attempted to gather consumer reaction and attitudes towards hosepipe bans. It emerged that for consumers the main areas of concern are garden watering, car washing and social relationships:

"The driveway is a gateway to my house; people view that, and they view you as a

² This research took the form of 6 qualitative workshops, designed to spark debate, comprising of 9 participants: 3 whom were supporters of hosepipe bans, 3 participants whom were against hosepipe bans and 3 participants whom were 'on the fence'. In addition to these workshops, 5 'at home in-depth interviews' with selected customers were also conducted.



¹ This survey was completed by 775 respondents; These respondents were selected to ensure representativeness based on gender, age, SEG & location; the data was weighted on unmetered and metered status for a 50/50 split. Focus groups were also conducted. These focus groups had 8-9 participants each, these participants had a variety of attitudes towards the environment (and were also a mix of ethnicities, ages and genders).

presentable person."

- "My son likes to water the plants with me and help his dad wash his bike; it's lovely to do things together."
- "The lawn being burned away is literally your money being burned away."

This report presents over thirty consumer quotes representing reaction to TUBs; these quotes mostly fall into the category of concerned homeowners who are worried that their garden, cars and social relationships will be damaged or diminished by a ban. However, these problems could be solved with handheld watering (which would not be banned under a hosepipe ban), implying that these consumers do not fully understand the ban, which is consistent with previous findings.

During the interviews, consumers were consulted on their views before and after being given information on 'water use and the impact of hosepipe bans.' As seen in Table 1, providing consumers with evidence on general water management almost always weakened support for TUBs. The two main concerns found in these interviews were that bans did not appear to save great amounts of water, and the amount of leakage.

Table 4.1 The effect that water usage statistics had on household views regarding TUBs

View prior to receiving info	View after having considered provided info	Associated Quote
Pro-ban	Pro-ban	"I'd still support a ban despite what we've heard, because every little helps"
Pro-ban	'On the fence'	"I just assumed hosepipes accounted for so much more water use"
Pro ban	Anti-ban	"When you see what a ban achieves, it just feels ridiculous"
'On the fence'	Anti-ban	"Even though I use my hosepipe a lot, the info today doesn't suggest me not using would make a great deal of difference"
Anti-ban	Anti-ban	"I'm even more anti that I was before given how much water they lose a day"

Source: Yorkshire Water (2018), Reducing Demand for Water Research

Some non-domestic consumer reactions can be found in a code of practice and guidelines on water use restrictions for water companies, published by UKWIR (2014). This included interviews with non-domestic public and private associations. Their responses suggest that water use restrictions would have a range of negative effects on their activities and businesses, including both financial and social consequences such as job losses and safety concerns. The table below presents some views of respondents in different sectors.

Table 4.2 Views of non-domestic water users on the impacts of TUBs on their organisations

Organisation	How TUBs affect their activities/business
British Swimming Pool Federation	'Demand in 2012 fell to 1000-1500 [swimming pools purchased] compared to 2500-3000 at time of [this] report (pre-2008 were 5-6000.'









Car Wash Association	'If car washes could not operate during droughts, dedicated car wash businesses would be closed.'
England Golf	'During 2012, there was a talk of a six month ban on sports in Thames Water area. Had this actually happened, 30,000 jobs would have been affected.'
HorticulturalTrades	'If landscapers cannot use water efficiently to establish plants during the first phase of TUBs, then they will not be hired to establish or replant gardens.
Association	There is an immediate knock on effect on the supply chain (garden centres and growers).'
Kent Cricket Board	'Watering between weekend fixtures is vital for pitch safety.'
	'If the going (firmness of the ground) cannot be managed within industry guidelines, trainers maypull horses from races to avoid injury.' This will lead
Racecourse Association	to lower attendance levels which has a negative economic impact on the rest of the industry.'
Turf Grass Growers	'If $\left[\right]$ customers cannot establish turfthere will be: adverse environmental
Association	impact, adverse social impact, job losses, loss of income and wasted crops [for turf growers].'
Wandsworth Borough Council	'The impacts of not being able to water planted bedding plants and street trees is financial (tens of thousands of pounds).'

The business plans of some UK water companies also include some additional insight on consumer attitudes towards TUBs, as presented in Table 3. Mixed consumer attitudes on TUBs emerge from these plans. Most providers stated that their consumers would want to either avoid TUBs entirely, or to keep the frequency to as low as 1 in every 10 years. However, some of these consumer responses imply that there may be some support for the use of TUBs and did not see a reduction of their frequency as a priority. These perceptions are also consistent with previous willingness to pay research, which found that consumers would prefer to experience water restrictions than see an increase in their bills.

Appendix 5: Supply-side drought management actions

Please see the following in the separate Appendix 5 spreadsheet;

Appendix 5.1: North Area options

Appendix 5.2: South Area options

Appendix 5.3: South West Area options

Appendix 5.4: North West Area options

Appendix 5.5: River options

Appendix 5.6: Long-term options

Appendix 6: Habitats Regulations Assessment

Introduction

Background

Water companies in England and Wales are required to prepare and maintain statutory Drought Plans under Sections 39B and 39C of the Water Industry Act 1991, as amended by the Water Act 2014, which set out the operational steps a company will take before, during and after a drought. The Water Industry Act 1991 (as amended) defines a Drought Plan as 'a plan for how the water undertaker will continue, during a period of drought, to discharge its duties to supply adequate quantities of wholesome water, with as little recourse as reasonably possible to Drought Orders or Drought Permits'.

A water company must ensure its Drought Plan meets the requirements of the Habitats Regulations before implementation. The requirement for a HRA is established through Council Directive 92/43/EEC on the Conservation of natural habitats and of wild fauna and flora, hereby referred to as the 'Habitats Directive', in Articles 6(3) and 6(4). The Habitats Directive is transposed into national legislation by the Conservation of Habitats and Species Regulations 2017. Under Regulations 63 and 105, any plan or project which is likely to have a significant effect on a European site (either alone or in-combination with other plans or projects) and is not directly connected with, or necessary for the management of the site, must be subject to a HRA to determine the implications for the site in view of its conservation objectives.

Water companies in England are required to produce a Drought Plan every five years and submit a draft plan to the Secretary State in line with the timescales set out in the Drought Plan (England) Direction 2016. The Environment Agency's Drought Plan Guidance 3 also specifies that a water company must ensure that its drought plan meets the requirements of the Habitats Regulations. The Environment Agency's 2015 Drought Plan Guidance advises companies to consult the UK Water Industry Research (UKWIR) report 'Strategic Environmental Assessment and Habitat Regulations Assessment - Guidance for Water Resources Management Plans and Drought Plans 4 in preparing its HRA. The UKWIR report recommends that all Drought Plans should be subject to the first stage of HRA, i.e. screening for Likely Significant Effects (LSE).

Requirement

The responsibility for undertaking the Habitats Regulations Assessment lies with Yorkshire Water as the Plan making authority.

HRA Guidance for the appraisal of Plans⁵, summarises the Habitats Regulations. Regulation 63(5) states that the Plan making authority (in this case Yorkshire Water) shall adopt, or otherwise give effect to, the Plan only after having ascertained that it will not adversely affect the integrity of a European site, subject to Regulation 64 or 105 of the

³ Environment Agency (2015) *How to write and publish a Drought Plan*, December 2015. Available at https://www.gov.uk/government/collections/how-to-write-and-publish-a-drought-plan.

⁴ UKWIR (2012) Strategic Environmental Assessment and Habitats Regulations Assessments - Guidance for Water Resources Management Plans and Drought Plans (WR/02/A).

⁵ Tyldesley, D. & Chapman, C. (2015) The Habitats Regulations Assessment Handbook. DTA Publications. Version 4.

Habitats Regulations.

Regulation 64 of the Habitats Regulations states:

- (1) If the competent authority is satisfied that, there being no alternative solutions, the plan or project must be carried out for imperative reasons of overriding public interest (which, subject to paragraph (2), may be of a social or economic nature), it may agree to the plan or project notwithstanding a negative assessment of the implications for the European site or the European offshore marine site (as the case may be).
- (2) Where the site concerned hosts a priority natural habitat type or a priority species, the reasons referred to in paragraph (1) must be either—
- (a) reasons relating to human health, public safety or beneficial consequences of primary importance to the environment; or
- (b) any other reasons which the competent authority, having due regard to the opinion of the European Commission, considers to be imperative reasons of overriding public interest.

Regulation 105 of the Habitats Regulations states:

- (1) Where a land use plan—
- (a) is likely to have a significant effect on a European site or a European offshore marine site (either alone or in combination with other plans or projects), and
- (b) is not directly connected with or necessary to the management of the site, the plan-making authority for that plan must, before the plan is given effect, make an appropriate assessment of the implications for the site in view of that site's conservation objectives.
- (2) The plan-making authority must for the purposes of the assessment consult the appropriate nature conservation body and have regard to any representations made by that body within such reasonable time as the authority specifies.
- (3) The plan-making authority must also, if it considers it appropriate, take the opinion of the general public, and if it does so, it must take such steps for that purpose as it considers appropriate.
- (4) In the light of the conclusions of the assessment, and subject to regulation 107, the plan-making authority must give effect to the land use plan only after having ascertained that it will not adversely affect the integrity of the European site or the European offshore marine site (as the case may be).
- (5) A plan-making authority must provide such information as the appropriate authority may reasonably require for the purposes of the discharge by the appropriate authority of its obligations under this Chapter.
- (6) This regulation does not apply in relation to a site which is-
- (a) a European site by reason of regulation 8(1)(c), or
- (b) a European offshore marine site by reason of regulation 18(c) of the Offshore Marine Conservation Regulations (site protected in accordance with Article 5(4) of the Habitats Directive).

Article 6 of the Habitats Directive (Council Directive 92/43/EEC on the conservation of natural habitats and of wild flora and fauna) states:

6(3). Any plan or project not directly connected with or necessary to the management of the site but likely to have a significant effect thereon, either individually or in combination with other plans or projects, shall be subject to appropriate assessment of its implications for the site in view of the site's

conservation objectives. In the light of the conclusions of the assessment of the implications for the site and subject to the provisions of paragraph 4, the competent national authorities shall agree to the plan or project only after having ascertained that it will not adversely affect the integrity of the site concerned and, if appropriate, after having obtained the opinion of the general public.

6(4). If, in spite of a negative assessment of the implications for the site and in the absence of alternative solutions, a plan or project must nevertheless be carried out for imperative reasons of overriding public interest, including those of a social or economic nature, the Member State shall take all compensatory measures necessary to ensure that the overall coherence of Natura 2000 is protected. It shall inform the Commission of the compensatory measures adopted.

Best practice guidance⁶ recommends that if there are no alternative solutions and if, in exceptional circumstances, it is proposed that a Plan be adopted despite the fact that it may adversely affect the integrity of a European site, the HRA will need to address and explain the Imperative Reasons of Overriding Public Interest (IROPI) which the Plan making authority considers to be sufficient to outweigh the potentially adverse effects on the European site(s). It must also agree and secure a package of compensation measures for the features of the site that may be adversely affected by implementation of the Plan.

Context

HRA refers to the assessment of the potential effects of a plan or project on one or more European sites, including Special Protection Areas (SPAs) and Special Areas of Conservation (SACs):

- SPAs are classified under the European Council Directive 'on the conservation of wild birds' (2009/147/EC; 'Birds Directive') for the protection of wild birds and their habitats (including particularly rare and vulnerable species listed in Annex 1 of the Birds Directive, and migratory species).
- SACs are designated under the European Habitats Directive (1991) and target particular habitats (Annex 1) and/or species (Annex II) identified as being of European importance.

The Government also expects proposed SPAs (pSPAs), candidate SACs (cSACs) and Ramsar sites to be included within the assessment:

• Ramsar sites support internationally **important wetland habitats** and are listed under the Convention on Wetlands of International Importance especially as Waterfowl Habitat (Ramsar Convention, 1971).

For ease of reference, all three of the above designations are collectively referred to in this document as "European sites", despite Ramsar sites being designated at the international level.

⁶ Tyldesley, D. & Chapman, C. (2015) *The Habitats Regulations Assessment Handbook*. DTA Publications. Version 4.

Approach

Overview of HRA stages

There are four stages of the HRA process:

- 1. Firstly, a screening process was undertaken to identify whether each drought management measure in Yorkshire Water's Drought Plan (either alone or in combination with other plans or projects) is likely to have any significant effects on European sites (reported in this HRA Report). There was an important judgment in the Court of Justice of the European Union (CJEU) in April 2018⁷ which ruled that Article 6(3) of the Habitats Directive must be interpreted as meaning that mitigation measures should be assessed within the framework of an Appropriate Assessment and that it is not permissible to take account of mitigation measures at the screening stage.
- 2. Where a likely significant effect cannot be ruled out (noting the precautionary principle and the requirement to exclude consideration of mitigation measures), an Appropriate Assessment should be undertaken of the drought management measure to determine whether this would adversely affect the integrity of the European site(s), either alone or in combination with other Drought Plan options or other plans and projects, taking into account available specific mitigation measures.
- 3. Where adverse effects cannot be ruled out at the Appropriate Assessment stage, alternative, reasonably feasible options should be examined to determine whether it is possible to avoid adverse effects on the integrity of the European site as Stage 3 of the HRA.
- 4. Stage 4 comprises an assessment of compensatory measures where, in the light of an assessment of Imperative Reasons of Overriding Public Interest, and consideration of compensation measures it has been concluded that the Ministers should be asked to determine that the Plan should proceed (this is decision of the Welsh Ministers, not Yorkshire Water).

This document reports the HRA screening (i.e. Stage 1 as identified above) carried out for Yorkshire Water's final Drought Plan 2019. The HRA screening reaches conclusions as to whether LSE on European designated sites of the drought options contained within Yorkshire Water's Drought Plan can be ruled out, and, as such, determines the requirement for Appropriate Assessment. HRA is based on a rigorous application of the precautionary principle. Where uncertainty or doubt remains, an impact should be assumed, triggering the requirement for Appropriate Assessment of that option. In the event of Appropriate Assessment being required, Yorkshire Water would consult Natural England on the approach taken in the HRA and to confirm the outcomes and next steps.

Yorkshire Water's Final Drought Plan forms an update to the 2017 Drought Plan, and reflects continued consultation with Natural England and the Environment Agency on a number of drought options, predominantly regarding the Environmental Assessment Reports (supporting environmental studies for the drought order / permits). There have been material changes to the Drought Plan and HRA since 2017, with the updates relating to the

⁷ Court of Justice of the European Union Case C-323/17: People over Wind & Sweetman v Coillte Teoranta

new drought options including the abstraction increase from the River Derwent at Loftsome Bridge and an increase to the annual abstraction form the River Wharfe.

Potential Impacts

To provide an indication of those measures more likely to have a significant effect on a European site(s), those drought management measures that are within 10km of a European site were identified initially. Consideration has also been given to the relative spatial locations of the drought management measures and designated sites within the same surface water and groundwater catchments and/or estuarine system to ensure that any hydrological connectivity over a longer distance that might affect water-dependent sites, qualifying features and designated mobile species has been taken into account. GIS data were used to map the locations and boundaries of European sites within or adjacent to the Yorkshire Water Water Resource Zones (WRZs) using publicly available data from Natural England.

The attributes of the European sites, which contribute to and define their integrity, have been considered with reference to Standard Data forms for SACs and SPAs and Information Sheets for Ramsar sites. An analysis of these information sources has enabled the identification of the site's qualifying features. This information, as well as Article 17 reporting, site conservation objectives, supplementary guidance, Site Improvement Plans and the supporting Site of Special Scientific Interest's favourable condition tables, has been used to identify those features of each site which determine current conservation status, site integrity and the specific sensitivities of the site. Analysis of how potential impacts of the drought management measures may affect a European site has been undertaken using this information. The locations of the supply side and drought permit/order options were also mapped in order to establish their geographic proximity to the European sites.

The Final Drought Plan 2019 proposes a number of options which would make more water available for supply than is available under normal licensed conditions. Drought options include demand side options (e.g. water use restrictions), continued utilisation of existing licensed water sources within Yorkshire Water's resource base (referred to as supply side options) and drought permits/orders.

Demand side options are designed to reduce the demand for water and the options available to Yorkshire Water are consistent across all resource zones (see **Table 6.1**).

Supply side measures are measures available to Yorkshire Water to introduce during the course of a drought to increase the amount of water available for supply. Supply side drought options that require drought permits/orders are listed in **Table 6.2**.

TABLE 6.1 DEMAND-SIDE DROUGHT MANAGEMENT OPTIONS (ALL WATER RESOURCE ZONES)

Demand-side options	Comments
Drought publicity campaigns	Increased water efficiency messages via increased customer communications.
Increased leakage detection and repair activity	Ensure that all maintenance programmes are up-to-date and undertake additional leakage control, leading to demonstrable water savings.
Introduction of temporary use ban	Restrictions on the use of hosepipes for a range of uses, including the washing of vehicles and boats, watering gardens and sports grounds and filling of paddling pools.
Introduction of a drought order to ban non-essential water uses (defined in the Drought Direction 2016)	Drought order to restrict non-essential water uses to be applied for when reservoir stocks fall below the Drought Control Line
Emergency drought order to temporarily supply water by means of rota cuts or standpipes	An Emergency Drought order may be applied for in the event of an exceptional drought, in consultation and liaison with the Environment Agency, local authorities and the Consumer Council for Water. This situation would be extremely unlikely to occur and would not arise under a repeat of the worst recorded drought events in Yorkshire.

TABLE 6.2 DROUGHT PERMIT / ORDER OPTIONS

Water Source		Type of Drought Management Option
Grid Surface	Water Resource Zone	
North Area	Standard Option Reservoirs [58]: North Area Reservoir 1, North Area Reservoir 2, North Area Reservoir 3, North Area Reservoir 4, North Area Reservoir 5	Compensation flow release reductions
	Long Term Option (LTO) [1]: North Yorkshire Groundwater increased abstraction	Increase in abstraction.
South Area	Standard Option Reservoirs [6]: South Area Reservoir 1, South Area Reservoir 2, South Area Reservoir 3, South Area Reservoir 4, South Area Reservoir 5, South Area Reservoir 6	Compensation flow or maintained flow release reductions

 $^{^{\}rm 8}$ The number in square bracket refers to the number of drought options within each area.

Water Source		Type of Drought Management Option
Calder Area	Standard Option Reservoirs [22]: South West Area Reservoir 1, South West Area Reservoir 2, South West Area Reservoir 3, South West Area Reservoir 4, South West Area Reservoir 5, South West Area Reservoir 6, South West Area Reservoir 8, South West Area Reservoir 7, South West Area Reservoir 2, South West Area Reservoir 9, South West Area Reservoir 10, South West Area Reservoir 11, South West Area Reservoir 12, South West Area Reservoir 13, South West Area Reservoir 14, South West Area Reservoir 15, South West Area Reservoir 16, South West Area Reservoir 17, South West Area Reservoir 18, South West Area Reservoir 19, South West Area Reservoir 20, South West Area Reservoir 21, South West Area Reservoir 20, South West Area Reservoir 21, South West Area Reservoir 22	Compensation flow release reductions
North West Area	Standard Option Reservoirs [11]: North West Area Reservoir 1, North West Area Reservoir 2, North West Area Reservoir 3, North West Area Reservoir 4, North West Area Reservoir 5, North West Area Reservoir 6, North West Area Reservoir 7, North West Area Reservoir 8, North West Area Reservoir 10, North West Area Reservoir 11	Compensation flow release reductions Increase abstraction to 10 Ml/d when reservoir stocks greater than 55 Ml.
	LTO [1]: North West Area Reservoir 9	Increase in abstraction from Reservoir. Water abstracted from the reservoir would be transferred via a temporary pipeline to the aqueduct for subsequent treatment at either Bradford WTW 1 or 2.
Stand Alone	Standard option [6]:	Increase river abstraction rates at
	Ouse increased abstraction	lower river flows
	Ure increased abstraction	Permit river abstraction at low flows
	Wharfe reduced regulated flow	Reduce river regulation requirements.
	Wharfe increased annual abstraction	Increase annual abstraction limit
	Hull increased abstraction	Reduce hands-off river flow to enable increased abstraction.
	Derwent annual abstraction increase	Increase annual abstraction limit

Water Source		Type of Drought Management Option
	LTO: [7] Ouse increased abstraction	Increase the abstraction capacity of the Ouse pumping station by 10 Ml/d.
		This would enable the full daily abstraction licence volume to be abstracted from the Ouse increased abstraction when river flows exceed the prescribed flow set in the abstraction licence (or in a drought permit if granted).
	Ouse water treatment works extension	Additional river abstraction and water treatment capacity (additional 22 Ml/d average abstraction) at Ouse abstraction, within existing abstraction licence conditions.
	Ouse Raw Water Transfer	Additional river abstraction capacity of 60 Ml/d to enable the full average abstraction licence quantity of 96 Ml/d average to be abstracted (130Ml/d peak). New raw water pipeline to link to existing raw water pipeline Ouse pumping station to River Derwent Water Treatment Works 1.
	Tees – Swale transfer	Permit abstraction of up to 60 MI/d from the River Tees for transfer by pipeline to the River Swale, with subsequent re-abstraction of the discharged water further downstream from the. Ouse increased abstraction.
	Tees - Derwent Pipeline	Abstraction of up to 40 Ml/d from the River Tees with construction of new pipelines to transfer the raw water to.
	This option would not be additional to the River Tees to River Swale Transfer option. Only one of these two options would be implemented.	River Derwent Water Treatment Works.
	Aire abstraction	New river abstraction of up to 50 MI/d
	East Yorkshire Groundwater Option 2	Increase in abstraction.
East Surface Wa	ter Resource Zone	
None n/a		n/a
East Groundwate	er Resource Zone	
None n/a		n/a

In determining the likelihood of significant effects on European sites from any drought management measure, particular consideration has been given to the possible source-receptor pathways through which effects may be transmitted from activities associated with the measures to features contributing to the integrity of the European sites (e.g. groundwater or surface water catchments, air, etc.). **Table 6.3** provides examples of the types of impacts the measures might have on European site qualifying features. Screening for LSEs has been determined on a proximity basis for many of the types of impacts, based on the proximity of the potential location of each measure to each European site.

However, there are many uncertainties associated with using set distances as there are very few standards available as a guide to how far impacts will extend. Different types of impacts can occur over different distances, and the assumptions and distances used in the HRA and justification for them are shown in **Table 6.3**.

Both construction and operational impacts must be considered in HRA Screening. Yorkshire Water's Final Drought Plan 2019 includes alternative long term options available to the company in the event of a third consecutive year of drought which would, if deployed, involve some construction activity (e.g. intakes, pumping stations, recommissioning of STW and pipelines). For all of the remaining options, there is no construction phase associated with the option and it is only operational impacts that will need to be considered.

Table 6.3 Potential Impacts of Drought Options⁹

Broad categories of potential impacts on European sites, with examples	Examples of operations responsible for impacts (Distance assumptions shown in italics)
Physical loss/damage - Destruction (including offsite effects, e.g. foraging habitat) - Smothering	Development and construction of built infrastructure associated with scheme, e.g. pipelines, temporary weirs, water treatment plant recommissioning, pipelines, desalination plants, pumping stations.
 Sedimentation / silting Prevention of natural processes Habitat degradation, reduction, loss Erosion Fragmentation Severance/barrier effect Edge effects 	Physical loss/damage is only likely to be significant where the boundary of the scheme extends within the boundary of the European site, or within an offsite area of known foraging, roosting, breeding habitat (that supports species for which a European site is designated), or where natural processes link the scheme to the site, such as through hydrological connectivity downstream of a scheme).
Non-physical disturbance	Noise from construction activities.
NoiseVisual presenceHuman presenceLight pollution	Taking into consideration the noise level generated from general building activity ¹⁰ (c. 122dB(A)) and considering the lowest noise level identified in appropriate guidance ¹¹ as likely to cause disturbance to bird species, it is concluded that noise impacts could be significant up to approximately 1km from the boundary of the European site.
	Noise from vehicular traffic during construction of scheme.
	Noise from construction traffic is only likely to be significant where the transport route to and from the scheme is within or in proximity to the boundary of the European site, or within/adjacent to an offsite area of known foraging, roosting, commuting, or breeding habitat (that supports species for which a European site is designated).
	Plant and personnel involved in construction and operation of schemes e.g. for maintenance.
	These effects (visual/human presence) are only likely to be

⁹ Note that the distances given in Table 2.3 are illustrative only and should be defined for each DP on a case by case basis.

¹⁰ British Standards Institute (BSI) (2009) BS5228 - Noise and Vibration Control on Construction and Open Sites. BSI, London.

¹¹ Environment Agency (2013) Bird Disturbance from Flood and Coastal Risk Management Construction Activities. Overarching Interpretive Summary Report. Prepared by Cascade Consulting (now Ricardo Energy & Environment Water and Environment Practice) and Institute of Estuarine and Coastal Studies.

Broad categories of potential impacts on Examples of operations responsible for impacts (Distance European sites, with examples assumptions shown in italics) significant where the boundary of the scheme extends within or is directly adjacent to the boundary of the European site, or within/adjacent to an offsite area of known foraging, roosting, breeding habitat (that supports species for which a European site is designated). Development of built infrastructure associated with scheme, which includes artificial lighting. Effects from light pollution are only likely to be significant where the boundary of the scheme is within 500 m of the boundary of the European site. From a review of Environment Agency internal guidance on HRA and various websites it is considered that effects of vibration and light are more likely to be significant if development is within 500 metres of a European site. Water table/availability Changes to water levels and flows due to water abstraction and storage. Drying Flooding / stormwater These effects are only likely to be significant where the Changes to surface water levels and flows boundary of the scheme extends within the same ground or Changes in groundwater levels and flows surface water catchment as the European site. However. Changes to coastal water movement these effects are dependent on hydrological continuity Interruption to hydrological continuity between the scheme and the European site, and sometimes, whether the scheme is up or down stream from the European Non-toxic/toxic contamination Changes to water salinity, nutrient levels, turbidity, thermal regime. Nutrient enrichment (e.g. of soils and water) Changes in salinity These effects are only likely to be significant where the Changes in thermal regime boundary of the scheme extends within the same ground or Changes in turbidity, changes in surface water catchment as the European site. However, these sedimentation/silting effects are dependent on hydrological continuity between the Dissolved oxygen sag scheme and the European site, and sometimes, whether the Free ammonia scheme is up or down stream from the European site. This Metal contamination level of information is not available until data such as Water pollution groundwater modelling is collected to accompany planning Soil contamination applications. Air Pollution Emissions of dust during earthworks, construction of plant and tunnel/pipeline construction associated with schemes. This effect is only likely to be significant where the construction works for the scheme are within or in proximity of the boundary of the European site¹³ Accidental spills of fuel or chemicals during the construction phase. Effects of water pollution are likely to be significant where works are in the vicinity of, or upstream of a European site. Mobilisation of contaminated soils or materials during excavations. These effects are only likely to be significant where the boundary of the scheme extends within the same ground or

Broad categories of potential impacts on European sites, with examples	Examples of operations responsible for impacts (Distance assumptions shown in italics)
	surface water catchment as the European site. However, these effects are dependent on hydrological connectivity between the scheme and the European site, and sometimes, whether the scheme is up or down stream from the European site.
	Air emissions associated with vehicular traffic during construction of schemes.
	This effect is only likely to be significant where the transport route to and from the scheme is within or in proximity to the boundary of the European site ^{12,13} .
Biological disturbance - Direct mortality - Changes to habitat availability	Potential mortality or injuring of terrestrial, aquatic and marine species during building of structures associated with the scheme.
 Out-competition by non-native species Selective extraction of species Introduction of disease Rapid population fluctuations Natural succession 	This effect is only likely to be significant when land take is within the boundary of the European site or within an offsite area of known foraging, roosting, breeding habitat (that supports species for which a European site is designated).
Trataira succession	Introduction of non-native or native invasive species due to contaminated vehicles, receiving water from canal and river transfers etc.
	This effect is only likely to be significant where the receiving water for the scheme is the European site or a tributary of the European site.

Environmental Assessment for the Drought Plan

For this Drought Plan, environmental assessment of each drought option has been undertaken, culminating in the production of Options Impact Screening Reports (OISR)¹⁴ and Environmental Assessment Reports (EARs) as described below. The outcomes of this assessment have informed this HRA.

According to the revised DPG, Drought Plan reporting requirements include undertaking significant environmental assessment which can be aligned to fulfil wider reporting requirements, such as those for HRA (and SEA if applicable). This approach ensures duplication of work between HRA, SEA and the Drought Plan itself can be minimised.

Yorkshire Water has undertaken environmental assessment of the Drought Plan supply options according to guidance in the 2015 Drought Plan Guidelines; specifically Section 3 of the Environment Agency's "Drought Plan Guideline Extra Information: Environmental Assessment for Water Company Drought Plans". This e is reported in the OISRs. For each drought option, the assessment involved four phases:

1. An assessment of the hydrological or hydrogeological effects of the proposed

¹² Highways Agency (2003) Design Manual for Roads and Bridges (DMRB), Volume 11.

¹³ Institute of Air Quality Management (2014) Guidance on the assessment of dust from demolition and construction v1.1.

¹⁴ YWSL (2017). Drought Plan: Drought Options Impact Screening. Final Report. Prepared by Ricardo Energy & Environment Water and Environment Practice (formerly Cascade Consulting). June 2017

action

- 2. An assessment of the environmental sensitivity of the affected areas
- 3. Identification of mitigation or compensation measures for impacted features
- 4. Development of an environmental monitoring plan, if required.

Phase 1 determined the zone and extent of hydrological influence of each drought option both on an individual basis, and taking into account cumulative effects of simultaneous option deployment where options were located within the same catchment, and across catchments. The Phase 1 assessment also considered cumulative effects of other discharges and abstractions using abstraction licence and discharge consent information supplied by the Environment Agency.

Using the outputs from Phase 1, sites and features which could be impacted were identified using GIS. These included European sites (SAC, SPA and RAMSAR). Phase 2 has considered the susceptibility of each site/feature to hydrological impacts (flow/level changes) in order to conclude as to the sensitivity of each site/feature, and thereby whether it should be taken forward for further consideration in the environmental assessment. Consideration of susceptibility in the case of SACs and SPAs took account of qualifying interests and whether, or to what extent, they were water dependent, and likely to be impacted by a drought option's implementation, taking into account the appropriate baseline conditions against which an impact would be likely to arise (often severe drought conditions).

Drought options within the Drought Plan comprise reservoir compensation release reductions, river abstraction licence changes, new river abstractions, inter-basin transfer, groundwater abstractions, and recommissioning treatment plants.

Consideration of In-Combination Effects

The Phase 1 hydrological impact assessment described above and documented in the OISR/EARs considered cumulative hydrological impacts of simultaneous deployment of options within the same catchments, and across different catchments. Cumulative impacts that could arise with other non-public water supply abstractions are also considered, as are indirect impacts on water quality as a result of reduced dilution. Article 6(3) of the Habitats Directive requires an Appropriate Assessment of 'Any plan or project not directly connected with or necessary to the management of the site but likely to have a significant effect thereon, either individually or in combination with other plans or projects, shall be subject to appropriate assessment of its implications for the site in view of the site's conservation objectives'.

The review has therefore considered the in-combination effects of the drought options in the YWSL Final DP, and the in-combination effects of the Final DP and a number of plans and projects, that could have an impact on the European sites identified within this HRA of the Final DP. The following plans and projects have been considered in the cumulatives effects assessment:

- Inter-option effects within the YWSL DP
- Other water company WRMPs and DPs:
 - Severn Trent

- United Utilities
- Northumbrian Water
- Anglian Water Services Limited
- Water Resource Management Plan for Yorkshire Water (2019)¹⁵
- Environment Agency National Drought Action Plan
- Canal and Rivers Trust Putting Water into Waterways Water Resources Strategy 2015-2020.

The assessment has used all publicly available information. It should also be noted that the water companies are at different stages of updating their WRMPs and DPs and therefore further updates may be required to the HRA cumulative assessment as these become available between the draft and final submissions.

The findings of the in-combination impact assessments between each drought option and the schemes above can be found in Table 6.5, column 6: 'Effect in combination with other options, plans and projects'.

Review of Consents

The Environment Agency's Review of Consents process considered all existing abstraction licences to determine whether any could have the potential to affect the hydrogeological or hydrological regime of European sites. Investigations of relevance to Yorkshire Water's Drought Plan include those which reviewed licences in relation to impacts on the Humber Estuary SAC / SPA / Ramsar (collectively referred to as the Humber Estuary European Marine Site (or EMS)), and the North Pennine Moors SAC / Moorhouse and Upper Teesdale SPA. The Humber Estuary investigation resulted in the modification of two abstraction licences for the river intakes from the River Ouse WTW, to include the requirement for installing fish protection measures, to reduce the potential for lamprey entrainment.

HRA Screening Results

Potential Effects of Drought Options

The HRA of the Final DP 2019 screened all of the drought options in each of YWSL WRZs. A total of 64 options (demand side, supply side and supply side drought permit/order options) were screened. This provided an indication of the schemes that may be likely to have a significant effect on a European site(s). The HRA screening matrix for this assessment is presented in **Tables 6.4 – 6.6**. As described above, an assessment of potential impacts on designated sites in proximity to the drought permit/order sites that were included in the 2013 DP was undertaken in consultation with Natural England. This screening assessment identified and agreed those designated sites that may be impacted during drought permit/order implementation, and this information was used to inform the HRA in 2013 and this update.

Effects in combination with other drought options within YWSL DP 2017 were assessed and

¹⁵ Yorkshire Water Services Limited 2018. Revised Draft Water Resources Management Plan 2019. September 2018.

are documented in the matrix.

The tables show that, apart from the North Yorkshire Groundwater increased abstraction drought option, all of the other options within YWSL DP 2019 are not considered likely to have significant adverse effects on the qualifying features of European sites.

Table 6.4 Screening of Demand Side Drought Options for Impacts on European Sites

Option	Likely Significant Effect and Potential for Alteration of Measure to Avoid Effects?	Further HRA Assessment Required?
Drought publicity campaigns	None – media/water efficiency campaign includes increased water efficiency messages via increased customer communications.	No
	No impacts on designated sites are anticipated, other than to acknowledge that decreased consumer demand will have a net positive effect in combination with existing abstraction and/or drought option sites that have the potential to impact European sites due to reduced pressure on water resources and reduced abstraction at source.	
Increased leakage detection and repair	None - it is envisaged that leakage detection and repair schemes will largely be undertaken primarily in urban areas.	No
activity	No impacts on designated sites are anticipated, other than to acknowledge that decreased consumer demand will have a net positive effect in combination with existing abstraction and/or drought option sites that have the potential to impact European sites due to reduced pressure on water resources and reduced abstraction at source.	
Introduction of temporary use ban	None – a hose pipe ban, or any restrictions on consumer water use are demand management measures and as such, are not anticipated to have impacts on European sites. It is acknowledged that decreased consumer demand will have a net positive effect in combination with existing abstraction and/or drought option sites that have the potential to impact European sites, due to reduced pressure on water resources and reduced abstraction at source.	No
Introduction of a drought order to ban non- essential water uses (defined in the Drought Direction 2016)	None – a non-essential use ban and its components are demand management measures and as such are not anticipated to have impacts on European sites. It is acknowledged that decreased consumer demand will have a net positive effect in combination with existing abstraction and/or drought option sites that have the potential to impact European sites due to reduced pressure on water resources and reduced abstraction at source.	No
Emergency drought order to temporarily supply water by means of rota cuts or standpipes	None – an emergency drought order includes extreme demand management measures and as such are not anticipated to have impacts on European sites. It is acknowledged that decreased consumer demand will have a net positive effect in combination with existing abstraction and/or drought option sites that have the potential to impact European sites due to reduced pressure on water resources and reduced abstraction at source.	No

Table 6.5 HRA Screening of Supply Side Drought Options

Option(s)	European Site within zone of minor, moderate or major hydrological impact ¹⁶	Qualifying features (European sites)	features/main habitats?	Potential likely significant effect of scheme on European site(s) alone?	Effect in combination with other options, plans and projects?	Is scheme likely to have a significant effect on European site(s)?
North Area Reser	voirs			•		
North Area Reservoir 1	North Pennine Moors SAC (0.60km)	Northern Atlantic wet heaths with Erica tetralix European dry heaths Juniperus communis formations on heaths orcalcareous grasslands Calaminarian grasslands of the Violetalia calaminariae Siliceous alpine and boreal grasslands Semi-natural dry grasslands and scrubland facies: on calcareous substrates (Festuco-Brometalia) Blanket bogs Petrifying springs with tufa formation (Cratoneurion) Alkaline fens Siliceous scree of the montane to snow levels (Androsacetalia alpinae and Galeopsietalia ladani) Calcareous rocky slopes with chasmo phytic vegetation Siliceous rocky slopes with	There is no construction related to this option and no operational impacts have been identified. The Moors are upstream of the impacted reach. The gradients between the moor and the valley are sufficiently steep that there would be no hydrodynamic connectivity between channel and the moor, particularly during dry conditions.	None	None	No

¹⁶ The distance given is to the nearest element of the drought option (e.g., impacted reaches or constructional element) and the designated site.

Option(s)	European Site within zone of minor, moderate or major hydrological impact ¹⁶	Qualifying features (European sites)	Potential for effects on qualifying features/main habitats?	Potential likely significant effect of scheme on European site(s) alone?	Effect in combination with other options, plans and projects?	Is scheme likely to have a significant effect on European site(s)?
		chasmophytic vegetation				
		Old sessile oak woods with <i>Ilex</i> and <i>Blechnum</i> in the British Isles				
		Saxifraga hirculus				
		Marsh saxifrage Saxifraga hirculus				
	North Pennine Moors SPA (0.60km)	Assemblages of breeding birds-upland moorland and grassland breeding birds with waterbodies. Species include common sandpiper, curlew and ringed plover. Golden Plover <i>Pluvialis apricaria</i>	There is no construction related to this option and no operational impacts have been identified. The Moors are upstream of the impacted reach. The gradients between the moor and the valley are sufficiently steep that there would be no hydrodynamic connectivity between channel and	None	None	No
		Hen harrier Circus cyaneus	the moor, particularly during dry conditions.			
		Merlin <i>Falco columbarius</i>				
		Peregrine Falco peregrinus				
		Dunlin <i>Calidris alpina schinzii</i>				
		Curlew Numenius arquata				
North Area reservoir 2	North Pennine Moors SAC (1km)	Northern Atlantic wet heaths with <i>Erica</i> tetralix	There is no construction related to this option and no operational impacts have been identified. The Moors are upstream of the impacted reach.	None	None	No
		European dry heaths Juniperus communis formations on heaths orcalcareous grasslands	The gradients between the moor and the valley are sufficiently steep that there would be no			
		Calaminarian grasslands of the Violetalia calaminariae	hydrodynamic connectivity between channel and the moor, particularly during dry conditions.			
		Siliceous alpine and boreal grasslands				
		Semi-natural dry grasslands and scrubland facies: on calcareous substrates (<i>Festuco-Brometalia</i>)				

Option(s)	European Site within zone of minor, moderate or major hydrological impact ¹⁶		features/main habitats?	Potential likely significant effect of scheme on European site(s) alone?	Effect in combination with other options, plans and projects?	Is scheme likely to have a significant effect on European site(s)?
		Blanket bogs				
		Petrifying springs with tufa formation (Cratoneurion)				
		Alkaline fens				
		Siliceous scree of the montane to snow levels (<i>Androsacetalia alpinae</i> and <i>Galeopsietalia ladani</i>)				
		Calcareous rocky slopes with chasmo phytic vegetation				
		Siliceous rocky slopes with chasmophytic vegetation				
		Old sessile oak woods with <i>Ilex</i> and <i>Blechnum</i> in the British Isles				
		Saxifraga hirculus				
		Marsh saxifrage Saxifraga hirculus				
	North Pennine Moors SPA (1km)	Assemblages of breeding birds-upland moorland and grassland breeding birds with waterbodies. Species include common sandpiper, curlew and ringed plover. Golden Plover Pluvialis apricaria Hen harrier Circus cyaneus Merlin Falco columbarius Peregrine Falco peregrinus Dunlin Calidris alpina schinzii	There is no construction related to this option and no operational impacts have been identified. The Moors are upstream of the impacted reach. The gradients between the moor and the valley are sufficiently steep that there would be no hydrodynamic connectivity between channel and the moor, particularly during dry conditions.	None	None	No
North Arcs	North Donning Magra	Curlew <i>Numenius arquata</i> Northern Atlantic wet heaths with <i>Erica</i>	There is no construction related to this entire	None	None	No
North Area	INOTHE PENNING MOOTS	Normem Alianilic wet neaths with <i>Efica</i>	There is no construction related to this option	None	None	No

Option(s)	within zone of minor, moderate or major hydrological impact ¹⁶	Qualifying features (European sites)	Potential for effects on qualifying features/main habitats?	likely significant effect of	Effect in combination with other options, plans and projects?	Is scheme likely to have a significant effect on European site(s)?
Reservoir 3	SAC (6.4km)	tetralix	and no operational impacts have been identified. The Moors are upstream of the impacted reach.			
		European dry heaths	The gradients between the moor and the valley			
		Juniperus communis formations on heaths orcalcareous grasslands	are sufficiently steep that there would be no			
		Calaminarian grasslands of the Violetalia calaminariae	hydrodynamic connectivity between channel and the moor, particularly during dry conditions.			
		Siliceous alpine and boreal grasslands				
		Semi-natural dry grasslands and scrubland facies: on calcareous substrates (<i>Festuco-Brometalia</i>)				
		Blanket bogs				
		Petrifying springs with tufa formation (Cratoneurion)				
		Alkaline fens				
		Siliceous scree of the montane to snow levels (<i>Androsacetalia alpinae</i> and <i>Galeopsietalia ladani</i>)				
		Calcareous rocky slopes with chasmo phytic vegetation				
		Siliceous rocky slopes with chasmophytic vegetation				
		Old sessile oak woods with <i>Ilex</i> and <i>Blechnum</i> in the British Isles				
		Saxifraga hirculus				
		Marsh saxifrage Saxifraga hirculus				
	North Pennine Moors SPA (6.4km)	Assemblages of breeding birds-upland moorland and grassland breeding birds with waterbodies. Species include	There is no construction related to this option and no operational impacts have been identified.	None	None	No

Option(s)	European Site within zone of minor, moderate or major hydrological impact ¹⁶	Qualifying features (European sites)	Potential for effects on qualifying features/main habitats?	Potential likely significant effect of scheme on European site(s) alone?	combination with other options, plans and projects?	Is scheme likely to have a significant effect on European site(s)?
		common sandpiper, curlew and ringed plover. Golden Plover Pluvialis apricaria Hen harrier Circus cyaneus Merlin Falco columbarius Peregrine Falco peregrinus Dunlin Calidris alpina schinzii Curlew Numenius arquata	The Moors are upstream of the impacted reach. The gradients between the moor and the valley are sufficiently steep that there would be no hydrodynamic connectivity between channel and the moor, particularly during dry conditions.			
North Area Reservoir 4	SAC (4.10km)	Northern Atlantic wet heaths with <i>Erica</i> tetralix European dry heaths Juniperus communis formations on heaths or calcareous grasslands Calaminarian grasslands of the Violetalia calaminariae Siliceous alpine and boreal grasslands Semi-natural dry grasslands and scrubland facies: on calcareous substrates (<i>Festuco-Brometalia</i>) Blanket bogs Petrifying springs with tufa formation (<i>Cratoneurion</i>) Alkaline fens Siliceous scree of the montane to snow levels (<i>Androsacetalia alpinae</i> and <i>Galeopsietalia ladani</i>) Calcareous rocky slopes with	There is no construction related to this option and no operational impacts have been identified. The Moors are upstream of the impacted reach. The gradients between the moor and the valley are sufficiently steep that there would be no hydrodynamic connectivity between channel and the moor, particularly during dry conditions.	None	None	No

Option(s)	European Site within zone of minor, moderate or major hydrological impact ¹⁶	Qualifying features (European sites)	features/main habitats?	Potential likely significant effect of scheme on European site(s) alone?	Effect in combination with other options, plans and projects?	Is scheme likely to have a significant effect on European site(s)?
		chasmophytic vegetation				
		Siliceous rocky slopes with chasmophytic vegetation				
		Old sessile oak woods with <i>Ilex</i> and <i>Blechnum</i> in the British Isles				
		Saxifraga hirculus				
		Marsh saxifrage Saxifraga hirculus				
		Assemblages of breeding birds-upland moorland and grassland breeding birds with waterbodies. Species include common sandpiper, curlew and ringed plover. Golden Plover <i>Pluvialis apricaria</i>	There is no construction related to this option and no operational impacts have been identified. The Moors are upstream of the impacted reach. The gradients between the moor and the valley are sufficiently steep that there would be no hydrodynamic connectivity between channel and	None	None	No
		Hen harrier Circus cyaneus	the moor, particularly during dry conditions.			
		Merlin <i>Falco columbarius</i>				
		Peregrine Falco peregrinus				
		Dunlin <i>Calidris alpina schinzii</i>				
		Curlew Numenius arquata				
North Area Reservoir 6	North Pennine Moors SAC (0.6km)	Northern Atlantic wet heaths with <i>Erica</i> tetralix	There is no construction related to this option and no operational impacts have been identified.	None	No	No
		European dry heaths	The Moors are designated on higher elevations			
		Juniperus communis formations on heaths or calcareous grasslands	above the river level. The gradients between the moor and the valley are sufficiently steep that			
		Calaminarian grasslands of the Violetalia calaminariae	there would be no hydrodynamic connectivity between channel and the moor, particularly			
		Siliceous alpine and boreal grasslands	during dry conditions			
		Semi-natural dry grasslands and				

Option(s)	European Site within zone of minor, moderate or major hydrological impact ¹⁶	Qualifying features (European sites)	features/main habitats?	Potential likely significant effect of scheme on European site(s) alone?	Effect in combination with other options, plans and projects?	Is scheme likely to have a significant effect on European site(s)?
		scrubland facies: on calcareous substrates (Festuco-Brometalia)				
		Blanket bogs				
		Petrifying springs with tufa formation (Cratoneurion)				
		Alkaline fens				
		Siliceous scree of the montane to snow levels (<i>Androsacetalia alpinae</i> and <i>Galeopsietalia ladani</i>)				
		Calcareous rocky slopes with				
		chasmophytic vegetation				
		Siliceous rocky slopes with chasmophytic vegetation				
		Old sessile oak woods with <i>Ilex</i> and <i>Blechnum</i> in the British Isles				
		Saxifraga hirculus				
		Marsh saxifrage Saxifraga hirculus				
	North Pennine Moors SPA (0.6km)	Assemblages of breeding birds-upland moorland and grassland breeding birds with waterbodies. Species include common sandpiper, curlew and ringed plover.	There is no construction related to this option and no operational impacts have been identified. The Moors are designated on higher elevations above the river level. The gradients between the moor and the valley are sufficiently steep that	None	No	No
		Golden Plover Pluvialis apricaria	there would be no hydrodynamic connectivity			
		Hen harrier <i>Circus cyaneus</i> Merlin <i>Falco columbarius</i>	between channel and the moor, particularly during dry conditions			
		Peregrine Falco peregrinus	and any container			
		Dunlin Calidris alpina schinzii				

Option(s)	European Site within zone of minor, moderate or major hydrological impact ¹⁶	Qualifying features (European sites)	Potential for effects on qualifying features/main habitats?	Potential likely significant effect of scheme on European site(s) alone?	Effect in combination with other options, plans and projects?	Is scheme likely to have a significant effect on European site(s)?
		Curlew Numenius arquata				
South Area Reser	rvoirs					
South Area Reservoir 1	North Pennine Moors SAC (5.50km)	Northern Atlantic wet heaths with Erica tetralix European dry heaths Juniperus communis formations on heaths orcalcareous grasslands Calaminarian grasslands of the Violetalia calaminariae Siliceous alpine and boreal grasslands Semi-natural dry grasslands and scrubland facies: on calcareous substrates (Festuco-Brometalia) Blanket bogs Petrifying springs with tufa formation (Cratoneurion) Alkaline fens Siliceous scree of the montane to snow levels (Androsacetalia alpinae and Galeopsietalia ladani) Calcareous rocky slopes with chasmophytic vegetation Siliceous rocky slopes with chasmophytic vegetation Old sessile oak woods with Ilex and Blechnum in the British Isles Saxifraga hirculus	There is no construction related to this option and no operational impacts have been identified. The Moors are upstream of the impacted reach. The gradients between the moor and the valley are sufficiently steep that there would be no hydrodynamic connectivity between channel and the moor, particularly during dry conditions.	None	None	No

Option(s)	European Site within zone of minor, moderate or major hydrological impact ¹⁶	Qualifying features (European sites)	features/main habitats?	Potential likely significant effect of scheme on European site(s) alone?	Effect in combination with other options, plans and projects?	Is scheme likely to have a significant effect on European site(s)?
	North Pennine Moors SPA (5.50km)	Marsh saxifrage Saxifraga hirculus Assemblages of breeding birds-upland moorland and grassland breeding birds with waterbodies. Species include common sandpiper, curlew and ringed plover. Golden Plover Pluvialis apricaria Hen harrier Circus cyaneus Merlin Falco columbarius Peregrine Falco peregrinus Dunlin Calidris alpina schinzii Curlew Numenius arquata	There is no construction related to this option and no operational impacts have been identified. The Moors are upstream of the impacted reach. The gradients between the moor and the valley are sufficiently steep that there would be no hydrodynamic connectivity between channel and the moor, particularly during dry conditions.	None	None	No
South Area Reservoir 2	Peak District Moors (South Pennine Moors Phase 1) SPA (<0.50km)	Short eared owl Asio flammeus Merlin Falco columbarius Golden plover Pluvialis apricaria Peregrine Falco peregrinus Dunlin Calidris alpina schinzii Northern Atlantic wet heaths with Erica	There is no construction related to this option and no operational impacts have been identified. The Moors are upstream of the impacted reach. The gradients between the moor and the valley are sufficiently steep that there would be no hydrodynamic connectivity between channel and the moor, particularly during dry conditions. There is no construction related to this option	None	None	No
	SAC (<0.50km)	tetralix European dry heaths Blanket bogs Transition mires and quaking bogs Old sessile oak woods with Ilex and Blechnum in the British Isles	and no operational impacts have been identified. The Moors are upstream of the impacted reach. The gradients between the moor and the valley are sufficiently steep that there would be no hydrodynamic connectivity between channel and the moor, particularly during dry conditions.	INOTIC	NOTIC	INU

Option(s)	European Site within zone of minor, moderate or major hydrological impact ¹⁶	Qualifying features (European sites)	features/main habitats?	Potential likely significant effect of scheme on European site(s) alone?	Effect in combination with other options, plans and projects?	Is scheme likely to have a significant effect on European site(s)?
South Area Reservoir 3	(South Pennine	Short eared owl Asio flammeus Merlin Falco columbarius Golden plover Pluvialis apricaria Peregrine Falco peregrinus Dunlin Calidris alpina schinzii	There is no construction related to this option and no operational impacts have been identified. The Moors are upstream of the impacted reach. The gradients between the moor and the valley are sufficiently steep that there would be no hydrodynamic connectivity between channel and the moor, particularly during dry conditions.	None	None	No
	SAC (1.90km)	Northern Atlantic wet heaths with <i>Erica</i> tetralix European dry heaths Blanket bogs Transition mires and quaking bogs Old sessile oak woods with <i>Ilex</i> and <i>Blechnum</i> in the British Isles	There is no construction related to this option and no operational impacts have been identified. The Moors are upstream of the impacted reach. The gradients between the moor and the valley are sufficiently steep that there would be no hydrodynamic connectivity between channel and the moor, particularly during dry conditions.	None	None	No
South Area Reservoir 4	(South Pennine	Short eared owl Asio flammeus Merlin Falco columbarius Golden plover Pluvialis apricaria Peregrine Falco peregrinus Dunlin Calidris alpina schinzii	There is no construction related to this option and no operational impacts have been identified. The Moors are upstream of the impacted reach. The gradients between the moor and the valley are sufficiently steep that there would be no hydrodynamic connectivity between channel and the moor, particularly during dry conditions.	None	None	No
	SAC (4.40km)	Northern Atlantic wet heaths with <i>Erica</i> tetralix European dry heaths Blanket bogs Transition mires and quaking bogs Old sessile oak woods with <i>Ilex</i> and	There is no construction related to this option and no operational impacts have been identified. The Moors are upstream of the impacted reach. The gradients between the moor and the valley are sufficiently steep that there would be no hydrodynamic connectivity between channel and	None	None	No

Option(s)	European Site within zone of minor, moderate or major hydrological impact ¹⁶	Qualifying features (European sites)	Potential for effects on qualifying features/main habitats?	Potential likely significant effect of scheme on European site(s) alone?	Effect in combination with other options, plans and projects?	Is scheme likely to have a significant effect on European site(s)?
		Blechnum in the British Isles	the moor, particularly during dry conditions.			
South Area Reservoir 5	(South Pennine	Short eared owl Asio flammeus Merlin Falco columbarius Golden plover Pluvialis apricaria Peregrine Falco peregrinus Dunlin Calidris alpina schinzii	There is no construction related to this option and no operational impacts have been identified. The Moors are upstream of the impacted reach. The gradients between the moor and the valley are sufficiently steep that there would be no hydrodynamic connectivity between channel and the moor, particularly during dry conditions.	None	None	No
	SAC (2.15km)	Northern Atlantic wet heaths with <i>Erica tetralix</i> European dry heaths Blanket bogs Transition mires and quaking bogs Old sessile oak woods with <i>Ilex</i> and <i>Blechnum</i> in the British Isles	There is no construction related to this option and no operational impacts have been identified. The Moors are upstream of the impacted reach. The gradients between the moor and the valley are sufficiently steep that there would be no hydrodynamic connectivity between channel and the moor, particularly during dry conditions.	None	None	No
South Area Reservoir 6	SAC (<1km)	Northern Atlantic wet heaths with Erica tetralix European dry heaths Blanket bogs Transition mires and quaking bogs Old sessile oak woods with Ilex and Blechnum in the British Isles	There is no construction related to this option and no operational impacts have been identified. The Moors are upstream of the impacted reach. The gradients between the moor and the valley are sufficiently steep that there would be no hydrodynamic connectivity between channel and the moor, particularly during dry conditions.	None	None	No
	(South Pennine	Short eared owl <i>Asio flammeus</i> Merlin <i>Falco columbarius</i> Golden plover <i>Pluvialis apricaria</i>	There is no construction related to this option and no operational impacts have been identified. None. The Moors are upstream of the impacted reach. The gradients between the moor and the valley are sufficiently steep that there would be	None	None	No

Option(s)	European Site within zone of minor, moderate or major hydrological impact ¹⁶	Qualifying features (European sites)	Potential for effects on qualifying features/main habitats?	Potential likely significant effect of scheme on European site(s) alone?	Effect in combination with other options, plans and projects?	Is scheme likely to have a significant effect on European site(s)?
	(<1km)		no hydrodynamic connectivity between channel and the moor, particularly during dry conditions.			
Calder Area Rese	rvoirs		and the most, particularly during ary conditions.			
Calder Area Reservoir 1 Calder Area Reservoir 2 Calder Area Reservoir 3 Calder Area Reservoir 6	Peak District Moors (South Pennine Moors Phase 1) SPA	Northern Atlantic wet heaths with <i>Erica tetralix</i> European dry heaths Blanket bogs Transition mires and quaking bogs Old sessile oak woods with <i>Ilex</i> and <i>Blechnum</i> in the British Isles Short eared owl <i>Asio flammeus</i> Merlin <i>Falco columbarius</i> Golden plover <i>Pluvialis apricaria</i> Merlin <i>Falco columbarius</i> Peregrine <i>Falco peregrinus</i> Dunlin <i>Calidris alpina schinzii</i>	There is no construction related to these options and no operational impacts have been identified. The Moors are upstream of the impacted reach. The gradients between the moor and the valley are sufficiently steep that there would be no hydrodynamic connectivity between channel and the moor, particularly during dry conditions. The drought options will only affect flows downstream of reservoirs. Drought options will help to maintain rate of drawdown within the bounds of normal operations.	None	None	No
Calder Area Reservoir 4	SAC (<1km)	Northern Atlantic wet heaths with <i>Erica tetralix</i> European dry heaths Blanket bogs Transition mires and quaking bogs Old sessile oak woods with <i>Ilex</i> and <i>Blechnum</i> in the British Isles	There is no construction related to these options and no operational impacts have been identified. The Moors are upstream of the impacted reach. The gradients between the moor and the valley are sufficiently steep that there would be no hydrodynamic connectivity between channel and the moor, particularly during dry conditions. The drought options will only affect flows downstream	None	None	No
	Peak District Moors	Short eared owl Asio flammeus	of reservoirs. Drought options will help to	None	None	No

Option(s)	European Site within zone of minor, moderate or major hydrological impact ¹⁶	Qualifying features (European sites)	features/main habitats?	Potential likely significant effect of scheme on European site(s) alone?	Effect in combination with other options, plans and projects?	Is scheme likely to have a significant effect on European site(s)?
	(South Pennine	Merlin Falco columbarius	maintain rate of drawdown within the bounds of			
	(~11411)	Golden plover <i>Pluvialis apricaria</i> Merlin <i>Falco columbarius</i> Peregrine <i>Falco peregrinus</i> Dunlin <i>Calidris alpina schinzii</i>	normal operations.			
Reservoir 5 SAC (<1km) Peak District Moor: (South Pennine	SAC (<1km)	Northern Atlantic wet heaths with <i>Erica tetralix</i> European dry heaths Blanket bogs Transition mires and quaking bogs Old sessile oak woods with <i>Ilex</i> and <i>Blechnum</i> in the British Isles	There is no construction related to this option and no operational impacts have been identified. The Moors are on higher elevations above the impacted reach. The gradients between the moor and the valley are sufficiently steep that there would be no hydrodynamic connectivity between channel and the moor, particularly during dry conditions. The drought options will only affect flows downstream of reservoirs. Drought options will help to maintain rate of drawdown within the bounds of normal operations.	None	None	No
	(South Pennine Moors Phase 1) SPA	Short eared owl Asio flammeus Merlin Falco columbarius Golden plover Pluvialis apricaria Merlin Falco columbarius Peregrine Falco peregrinus Dunlin Calidris alpina schinzii		None	None	No
Calder Area Reservoir 7	SAC (<1km)	Northern Atlantic wet heaths with <i>Erica</i> tetralix European dry heaths Blanket bogs Transition mires and quaking bogs Old sessile oak woods with <i>Ilex</i> and <i>Blechnum</i> in the British Isles	There is no construction related to this option and no operational impacts have been identified. The Moors are upstream of the impacted reach. The gradients between the moor and the valley are sufficiently steep that there would be no hydrodynamic connectivity between channel and the moor, particularly during dry conditions. The	None	None	No

Option(s)	European Site within zone of minor, moderate or major hydrological impact ¹⁶	Qualifying features (European sites)	features/main habitats?	Potential likely significant effect of scheme on European site(s) alone?	Effect in combination with other options, plans and projects?	Is scheme likely to have a significant effect on European site(s)?
		Short eared owl <i>Asio flammeus</i> Merlin <i>Falco columbarius</i>	drought options will only affect flows downstream of reservoirs.	None	None	No
	(South Pennine	Golden plover <i>Pluvialis apricaria</i>				
	Moors Phase 1) SPA (<1km)	Merlin <i>Falco columbarius</i> Peregrine <i>Falco peregrinus</i>				
		Dunlin Calidris alpina schinzii				
Calder Area Reservoir 8	SAC (1.70km)	Northern Atlantic wet heaths with <i>Erica tetralix</i> European dry heaths Blanket bogs Transition mires and quaking bogs Old sessile oak woods with <i>Ilex</i> and <i>Blechnum</i> in the British Isles	There is no construction related to this option and no operational impacts have been identified. The Moors are upstream of the impacted reach. The gradients between the moor and the valley are sufficiently steep that there would be no hydrodynamic connectivity between channel and the moor, particularly during dry conditions. The drought options will only affect flows downstream	None	None	No
	Peak District Moors	Short eared owl Asio flammeus	of reservoirs.	None	None	No
	(South Pennine Moors Phase 1) SPA (1.70km)	Merlin Falco columbarius Golden plover Pluvialis apricaria Merlin Falco columbarius Peregrine Falco peregrinus Dunlin Calidris alpina schinzii				
Calder Area Reservoir 9	SAC (1.35km)	Northern Atlantic wet heaths with <i>Erica tetralix</i> European dry heaths Blanket bogs Transition mires and quaking bogs Old sessile oak woods with <i>Ilex</i> and <i>Blechnum</i> in the British Isles	There is no construction related to this option and no operational impacts have been identified. The Moors are upstream of the impacted reach. The gradients between the moor and the valley are sufficiently steep that there would be no hydrodynamic connectivity between channel and the moor, particularly during dry conditions. The	None	None	No

Option(s)	within zone of minor, moderate or major hydrological impact ¹⁶	Qualifying features (European sites)	features/main habitats?	Potential likely significant effect of scheme on European site(s) alone?	Effect in combination with other options, plans and projects?	Is scheme likely to have a significant effect on European site(s)?
	(South Pennine Moors Phase 1) SPA (1.35km)	Short eared owl Asio flammeus Merlin Falco columbarius Golden plover Pluvialis apricaria Merlin Falco columbarius Peregrine Falco peregrinus Dunlin Calidris alpina schinzii	drought options will only affect flows downstream of reservoirs.		None	No
Calder Area Reservoir 10	SAC (<1km)	Northern Atlantic wet heaths with <i>Erica tetralix</i> European dry heaths Blanket bogs Transition mires and quaking bogs Old sessile oak woods with <i>Ilex</i> and <i>Blechnum</i> in the British Isles	and no operational impacts have been identified. The Moors are upstream of the impacted reach. The gradients between the moor and the valley are sufficiently steep that there would be no hydrodynamic connectivity between channel and the moor, particularly during dry conditions. The drought options will only affect flows downstream.	None	None	No
(South Pennine	(South Pennine Moors Phase 2) SPA (<1km)	Short eared owl <i>Asio flammeus</i> Merlin <i>Falco columbarius</i> Golden plover <i>Pluvialis apricaria</i> Merlin <i>Falco columbarius</i> Peregrine <i>Falco peregrinus</i> Dunlin <i>Calidris alpina schinzii</i>		None	None	No
Calder Area Reservoir 11	SAC (<1km)	Northern Atlantic wet heaths with <i>Erica tetralix</i> European dry heaths Blanket bogs Transition mires and quaking bogs Old sessile oak woods with <i>Ilex</i> and <i>Blechnum</i> in the British Isles	There is no construction related to this option and no operational impacts have been identified. The Moors are upstream of the impacted reach. The gradients between the moor and the valley are sufficiently steep that there would be no hydrodynamic connectivity between channel and the moor, particularly during dry conditions. The	None	None	No

Option(s)	European Site within zone of minor, moderate or major hydrological impact ¹⁶	Qualifying features (European sites)	features/main habitats?	Potential likely significant effect of scheme on European site(s) alone?	Effect in combination with other options, plans and projects?	Is scheme likely to have a significant effect on European site(s)?
		Short eared owl <i>Asio flammeus</i> Merlin <i>Falco columbarius</i>	drought options will only affect flows downstream of reservoirs.	None	None	No
	Moore Phase 2) SDA	Golden plover <i>Pluvialis apricaria</i> Merlin <i>Falco columbarius</i> Peregrine <i>Falco peregrinus</i> Dunlin <i>Calidris alpina schinzii</i>				
Calder Area Reservoir 12	SAC (1.4km)	Northern Atlantic wet heaths with <i>Erica tetralix</i> European dry heaths Blanket bogs Transition mires and quaking bogs Old sessile oak woods with <i>llex</i> and <i>Blacknyym</i> in the Pritiple Islan.	There is no construction related to this option and no operational impacts have been identified. The Moors are upstream of the impacted reach. The gradients between the moor and the valley are sufficiently steep that there would be no hydrodynamic connectivity between channel and the moor, particularly during dry conditions. The drought options will only affect flows downstream	None	None	No
	(South Pennine	Short eared owl Asio flammeus Merlin Falco columbarius Golden plover Pluvialis apricaria Merlin Falco columbarius	of reservoirs.	None	None	No
		Peregrine <i>Falco peregrinus</i> Dunlin <i>Calidris alpina schinzii</i>				
Calder Area Reservoir 13	SAC (<1km or within	Northern Atlantic wet heaths with <i>Erica</i> tetralix European dry heaths Blanket bogs	There is no construction related to this option and no operational impacts have been identified. The Moors are upstream of the impacted reach. The gradients between the moor and the valley	None	None	No
Calder Area Reservoir 14		Transition mires and quaking bogs Old sessile oak woods with <i>Ilex</i> and <i>Blechnum</i> in the British Isles	are sufficiently steep that there would be no hydrodynamic connectivity between channel and the moor, particularly during dry conditions. The			

Option(s)	within zone of minor, moderate or major hydrological impact ¹⁶	Qualifying features (European sites)	features/main habitats?	Potential likely significant effect of scheme on European site(s) alone?	Effect in combination with other options, plans and projects?	Is scheme likely to have a significant effect on European site(s)?
	(South Pennine Moors Phase 2) SPA (<1km or within designation)	Short eared owl Asio flammeus Merlin Falco columbarius Golden plover Pluvialis apricaria Merlin Falco columbarius Peregrine Falco peregrinus Dunlin Calidris alpina schinzii	drought options will only affect flows downstream of reservoirs. Drought options will help to maintain rate of drawdown within the bounds of normal operations.		None	No
Calder Area Reservoir 15	SAC (2.15km)	Northern Atlantic wet heaths with <i>Erica tetralix</i> European dry heaths Blanket bogs Transition mires and quaking bogs Old sessile oak woods with <i>Ilex</i> and <i>Blechnum</i> in the British Isles	and no operational impacts have been identified. The Moors are upstream of the impacted reach. The gradients between the moor and the valley are sufficiently steep that there would be no hydrodynamic connectivity between channel and the moor, particularly during dry conditions. The drought options will only affect flows downstream.	None	None	No
(South Pennine	(South Pennine Moors Phase 2) SPA (2.15km)	Short eared owl <i>Asio flammeus</i> Merlin <i>Falco columbarius</i> Golden plover <i>Pluvialis apricaria</i> Merlin <i>Falco columbarius</i> Peregrine <i>Falco peregrinus</i> Dunlin <i>Calidris alpina schinzii</i>		None	None	No
Calder Area Reservoir 16	SAC (<0.50km)	Northern Atlantic wet heaths with <i>Erica tetralix</i> European dry heaths Blanket bogs Transition mires and quaking bogs Old sessile oak woods with <i>Ilex</i> and <i>Blechnum</i> in the British Isles	There is no construction related to this option and no operational impacts have been identified. The Moors are upstream of the impacted reach. The gradients between the moor and the valley are sufficiently steep that there would be no hydrodynamic connectivity between channel and the moor, particularly during dry conditions. The	None	None	No

Option(s)	European Site within zone of minor, moderate or major hydrological impact ¹⁶	Qualifying features (European sites)	Potential for effects on qualifying features/main habitats?	Potential likely significant effect of scheme on European site(s) alone?	Effect in combination with other options, plans and projects?	Is scheme likely to have a significant effect on European site(s)?
	(South Pennine	Short eared owl Asio flammeus Merlin Falco columbarius Golden plover Pluvialis apricaria Merlin Falco columbarius Peregrine Falco peregrinus Dunlin Calidris alpina schinzii	drought options will only affect flows downstream of reservoirs. Drought options will help to maintain rate of drawdown within the bounds of normal operations.	None	None	No
Calder Area Reservoir 17	SAC (within designation)	Northern Atlantic wet heaths with <i>Erica</i> tetralix European dry heaths Blanket bogs Transition mires and quaking bogs Old sessile oak woods with <i>Ilex</i> and <i>Blechnum</i> in the British Isles	None. No hydrological continuity with the canal.	None	None	No
	(South Pennine Moors Phase 2) SPA (within designation)	Short eared owl Asio flammeus Merlin Falco columbarius Golden plover Pluvialis apricaria Merlin Falco columbarius Peregrine Falco peregrinus Dunlin Calidris alpina schinzii		None	None	No
Calder Area Reservoir 18 Calder Area Reservoir 19	SAC (<0.5km)	Northern Atlantic wet heaths with <i>Erica tetralix</i> European dry heaths Blanket bogs Transition mires and quaking bogs Old sessile oak woods with <i>Ilex</i> and <i>Blechnum</i> in the British Isles	There is no construction related to this option and no operational impacts have been identified. The Moors are upstream of the impacted reach. The gradients between the moor and the valley are sufficiently steep that there would be no hydrodynamic connectivity between channel and the moor, particularly during dry conditions. The	None	None	No

Option(s)	European Site within zone of minor, moderate or major hydrological impact ¹⁶	Qualifying features (European sites)		Potential likely significant effect of scheme on European site(s) alone?	Effect in combination with other options, plans and projects?	Is scheme likely to have a significant effect on European site(s)?
	(South Pennine	Short eared owl Asio flammeus Merlin Falco columbarius Golden plover Pluvialis apricaria Merlin Falco columbarius Peregrine Falco peregrinus Dunlin Calidris alpina schinzii	drought options will only affect flows downstream of reservoirs. Drought options will help to maintain rate of drawdown within the bounds of normal operations.	None	None	No
Calder Area Reservoir 20	SAC (2.6km)	h Pennine Moors (2.6km) Northern Atlantic wet heaths with Erica tetralix European dry heaths Blanket bogs Transition mires and quaking bogs Old sessile oak woods with Ilex and Rlechnym in the Pritical Leles There is no construction related to this optic and no operational impacts have been iden. The Moors are upstream of the impacted reacher are sufficiently steep that there would be not hydrodynamic connectivity between channed the moor, particularly during dry conditions.	There is no construction related to this option and no operational impacts have been identified. The Moors are upstream of the impacted reach. The gradients between the moor and the valley are sufficiently steep that there would be no hydrodynamic connectivity between channel and the moor, particularly during dry conditions. The drought options will only affect flows downstream	None	None	No
(S M	(South Pennine Moors Phase 1) SPA (2.6km)	Short eared owl Asio flammeus Merlin Falco columbarius Golden plover Pluvialis apricaria Merlin Falco columbarius Peregrine Falco peregrinus Dunlin Calidris alpina schinzii	of reservoirs. Drought options will help to maintain rate of drawdown within the bounds of normal operations.	None	None	No
Calder Area Reservoir 21	SAC (3.10km)	Northern Atlantic wet heaths with <i>Erica tetralix</i> European dry heaths Blanket bogs Transition mires and quaking bogs Old sessile oak woods with <i>Ilex</i> and <i>Blechnum</i> in the British Isles	There is no construction related to this option and no operational impacts have been identified. The Moors are upstream of the impacted reach. The gradients between the moor and the valley are sufficiently steep that there would be no hydrodynamic connectivity between channel and the moor, particularly during dry conditions. The	None	None	No

Option(s)	European Site within zone of minor, moderate or major hydrological impact ¹⁶	Qualifying features (European sites)	features/main habitats?	Potential likely significant effect of scheme on European site(s) alone?	Effect in combination with other options, plans and projects?	Is scheme likely to have a significant effect on European site(s)?
	(South Pennine Moors Phase 1) SPA (3.10km)	Short eared owl Asio flammeus Merlin Falco columbarius Golden plover Pluvialis apricaria Merlin Falco columbarius Peregrine Falco peregrinus Dunlin Calidris alpina schinzii	drought options will only affect flows downstream of reservoirs. Drought options will help to maintain rate of drawdown within the bounds of normal operations.	None	None	No
Reservoir 22 SAC (Peak (South	SAC (<1.0km)	Northern Atlantic wet heaths with Erica tetralix European dry heaths Blanket bogs Transition mires and quaking bogs Old sessile oak woods with Ilex and Blechnum in the British Isles	and no operational impacts have been identified. The Moors are upstream of the impacted reach. The gradients between the moor and the valley are sufficiently steep that there would be no hydrodynamic connectivity between channel and the moor, particularly during dry conditions. The drought options will only affect flows downstream	None	None	No
	(South Pennine Moors Phase 1) SPA (<1.0km)	Short eared owl Asio flammeus Merlin Falco columbarius Golden plover Pluvialis apricaria Merlin Falco columbarius Peregrine Falco peregrinus Dunlin Calidris alpina schinzii		None	None	No
North West Area	Reservoirs					
North Area Reservoir 1	SAC (1.20km)	Northern Atlantic wet heaths with <i>Erica</i> tetralix European dry heaths Blanket bogs Transition mires and quaking bogs	There is no construction related to this option and no operational impacts have been identified. The Moors are upstream of the impacted reach. The gradients between the moor and the valley are sufficiently steep that there would be no	None	None	No

Option(s)	European Site within zone of minor, moderate or major hydrological impact ¹⁶	Qualifying features (European sites)	Potential for effects on qualifying features/main habitats?	Potential likely significant effect of scheme on European site(s) alone?	Effect in combination with other options, plans and projects?	Is scheme likely to have a significant effect on European site(s)?
		Old sessile oak woods with <i>Ilex</i> and <i>Blechnum</i> in the British Isles	hydrodynamic connectivity between channel and the moor, particularly during dry conditions. The			
	(South Pennine	Short eared owl Asio flammeus Merlin Falco columbarius Golden plover Pluvialis apricaria Merlin Falco columbarius Peregrine Falco peregrinus Dunlin Calidris alpina schinzii	drought options will only affect flows downstream of reservoirs. Drought options will help to maintain rate of drawdown within the bounds of normal operations.	None	None	No
Reservoir 2 SAC (1. Peak Di (South I	SAC (1.0km)	Northern Atlantic wet heaths with <i>Erica</i> tetralix European dry heaths Blanket bogs Transition mires and quaking bogs Old sessile oak woods with <i>Ilex</i> and <i>Blechnum</i> in the British Isles	and no operational impacts have been identified. The Moors are upstream of the impacted reach. The gradients between the moor and the valley are sufficiently steep that there would be no hydrodynamic connectivity between channel and the moor, particularly during dry conditions. The drought options will only affect flows downstream	None	None	No
	(South Pennine Moors Phase 2) SPA	Short eared owl Asio flammeus Merlin Falco columbarius Golden plover Pluvialis apricaria Merlin Falco columbarius Peregrine Falco peregrinus Dunlin Calidris alpina schinzii		None	None	No
North Area Reservoir 3	SAC (<1.0km)	Northern Atlantic wet heaths with <i>Erica</i> tetralix European dry heaths Blanket bogs Transition mires and quaking bogs	There is no construction related to this option and no operational impacts have been identified. The Moors are upstream of the impacted reach. The gradients between the moor and the valley are sufficiently steep that there would be no	None	None	No

Option(s)	European Site within zone of minor, moderate or major hydrological impact ¹⁶	Qualifying features (European sites)	Potential for effects on qualifying features/main habitats?	Potential likely significant effect of scheme on European site(s) alone?	Effect in combination with other options, plans and projects?	Is scheme likely to have a significant effect on European site(s)?
		Old sessile oak woods with <i>Ilex</i> and <i>Blechnum</i> in the British Isles	hydrodynamic connectivity between channel and the moor, particularly during dry conditions. The			
	(South Pennine	Short eared owl Asio flammeus Merlin Falco columbarius Golden plover Pluvialis apricaria Merlin Falco columbarius Peregrine Falco peregrinus Dunlin Calidris alpina schinzii	drought options will only affect flows downstream of reservoirs. Drought options will help to maintain rate of drawdown within the bounds of normal operations.	None	None	No
North Area Reservoir 4 Peak (South Moors)	SAC (3.0km)	Northern Atlantic wet heaths with <i>Erica</i> tetralix European dry heaths Blanket bogs Transition mires and quaking bogs Old sessile oak woods with <i>Ilex</i> and <i>Blechnum</i> in the British Isles	There is no construction related to this option and no operational impacts have been identified. The Moors are upstream of the impacted reach. The gradients between the moor and the valley are sufficiently steep that there would be no hydrodynamic connectivity between channel and the moor, particularly during dry conditions. The drought options will only affect flows downstream	None	None	No
		Short eared owl Asio flammeus Merlin Falco columbarius Golden plover Pluvialis apricaria Merlin Falco columbarius Peregrine Falco peregrinus Dunlin Calidris alpina schinzii	of reservoirs. Drought options will help to maintain rate of drawdown within the bounds of normal operations.	None	None	No
North Area Reservoir 5	SAC (3.60km)	Northern Atlantic wet heaths with <i>Erica</i> tetralix European dry heaths Blanket bogs Transition mires and quaking bogs	There is no construction related to this option and no operational impacts have been identified. The Moors are upstream of the impacted reach. The gradients between the moor and the valley are sufficiently steep that there would be no	None	None	No

Option(s)	European Site within zone of minor, moderate or major hydrological impact ¹⁶	Qualifying features (European sites)	features/main habitats?	Potential likely significant effect of scheme on European site(s) alone?	Effect in combination with other options, plans and projects?	Is scheme likely to have a significant effect on European site(s)?
		Old sessile oak woods with <i>Ilex</i> and <i>Blechnum</i> in the British Isles	hydrodynamic connectivity between channel and the moor, particularly during dry conditions. The			
	Peak District Moors	Short eared owl Asio flammeus	drought options will only affect flows downstream	None	None	No
	(South Pennine	Merlin <i>Falco columbarius</i> Golden plover <i>Pluvialis apricaria</i>	of reservoirs. Drought options will help to maintain rate of drawdown within the bounds of normal operations.			
	Moors Phase 2) SPA	Merlin <i>Falco columbarius</i> Peregrine <i>Falco peregrinus</i>				
		Dunlin <i>Calidris alpina schinzii</i>				
	South Pennine Moors SAC (1.00km)	Northern Atlantic wet heaths with Erica tetralix European dry heaths Blanket bogs Transition mires and quaking bogs Old sessile oak woods with Ilex and Blechnum in the British Isles	and no operational impacts have been identified. The Moors are upstream of the impacted reach. The gradients between the moor and the valley are sufficiently steep that there would be no hydrodynamic connectivity between channel and the moor, particularly during dry conditions. The	None	None	No
	Peak District Moors	Short eared owl <i>Asio flammeus</i>	drought options will only affect flows downstream of reservoirs. Drought options will help to	None	None	No
	(South Pennine	Merlin <i>Falco columbarius</i>	maintain rate of drawdown within the bounds of			
	Moors Phase 2) SPA (1.00km)	Golden plover <i>Pluvialis apricaria</i> Merlin <i>Falco columbarius</i> Peregrine <i>Falco peregrinus</i> Dunlin <i>Calidris alpina schinzii</i>	normal operations.			
North Area Reservoir 7	SAC (<1.0km)	Northern Atlantic wet heaths with <i>Erica</i> tetralix European dry heaths Blanket bogs Transition mires and quaking bogs	There is no construction related to this option and no operational impacts have been identified. The Moors are upstream of the impacted reach. The gradients between the moor and the valley are sufficiently steep that there would be no	None	None	No

Option(s)	European Site within zone of minor, moderate or major hydrological impact ¹⁶	Qualifying features (European sites)	Potential for effects on qualifying features/main habitats?	Potential likely significant effect of scheme on European site(s) alone?	Effect in combination with other options, plans and projects?	Is scheme likely to have a significant effect on European site(s)?
		Old sessile oak woods with <i>Ilex</i> and <i>Blechnum</i> in the British Isles	hydrodynamic connectivity between channel and the moor, particularly during dry conditions. The			
	(South Pennine	Short eared owl Asio flammeus Merlin Falco columbarius Golden plover Pluvialis apricaria Merlin Falco columbarius Peregrine Falco peregrinus Dunlin Calidris alpina schinzii	drought options will only affect flows downstream of reservoirs. Drought options will help to maintain rate of drawdown within the bounds of normal operations.	None	None	No
Reservoir 8 SAC (<0.5) Peak Distri (South Per	SAC (<0.5km)	Northern Atlantic wet heaths with <i>Erica</i> tetralix European dry heaths Blanket bogs Transition mires and quaking bogs Old sessile oak woods with <i>Ilex</i> and <i>Blechnum</i> in the British Isles	There is no construction related to this option and no operational impacts have been identified. The Moors are upstream of the impacted reach. The gradients between the moor and the valley are sufficiently steep that there would be no hydrodynamic connectivity between channel and the moor, particularly during dry conditions. The drought options will only affect flows downstream	None	None	No
	(South Pennine Moors Phase 2) SPA	Short eared owl Asio flammeus Merlin Falco columbarius Golden plover Pluvialis apricaria Merlin Falco columbarius Peregrine Falco peregrinus Dunlin Calidris alpina schinzii	of reservoirs. Drought options will help to maintain rate of drawdown within the bounds of normal operations.	None	None	No
North Area Reservoir 9	SAC (2.20km)	Northern Atlantic wet heaths with <i>Erica</i> tetralix European dry heaths Blanket bogs Transition mires and quaking bogs	There is no construction related to this option and no operational impacts have been identified. The Moors are designated on higher elevations above the impacted reach. The gradients between the moor and the valley are sufficiently	None	None	No

Option(s)	European Site within zone of minor, moderate or major hydrological impact ¹⁶	Qualifying features (European sites)	Potential for effects on qualifying features/main habitats?	Potential likely significant effect of scheme on European site(s) alone?	Effect in combination with other options, plans and projects?	Is scheme likely to have a significant effect on European site(s)?
		Old sessile oak woods with <i>Ilex</i> and <i>Blechnum</i> in the British Isles	steep that there would be no hydrodynamic connectivity between channel and the moor,			
	Peak District Moors	Short eared owl Asio flammeus	options will only affect flows downstream of reservoirs. Drought options will help to maintain rate of drawdown within the bounds of normal	None	None	No
	(South Pennine	Merlin Falco columbarius				
	Moors Phase 2) SPA	Golden plover <i>Pluvialis apricaria</i> Merlin <i>Falco columbarius</i>				
	1(2 20km)	eregrine Falco peregrinus	operations.			
		Dunlin Calidris alpina schinzii				
North Area Reservoir 10	SAC (0.25km)	Northern Atlantic wet heaths with Erica tetralix European dry heaths Juniperus communis formations on heaths or calcareous grasslands Calaminarian grasslands of the Violetalia calaminariae Siliceous alpine and boreal grasslands Semi-natural dry grasslands and scrubland facies: on calcareous substrates (Festuco-Brometalia) Blanket bogs Petrifying springs with tufa formation (Cratoneurion) Alkaline fens Siliceous scree of the montane to snow levels (Androsacetalia alpinae and Galeopsietalia ladani)	There is no construction related to this option and no operational impacts have been identified. The Moors are upstream of the impacted reach. The gradients between the moor and the valley are sufficiently steep that there would be no hydrodynamic connectivity between channel and the moor, particularly during dry conditions. The drought options will only affect flows downstream of reservoirs. Drought options will help to maintain rate of drawdown within the bounds of normal operations.	None	None	No

Option(s)	European Site within zone of minor, moderate or major hydrological impact ¹⁶	Qualifying features (European sites)	Potential for effects on qualifying features/main habitats?	Potential likely significant effect of scheme on European site(s) alone?	Effect in combination with other options, plans and projects?	Is scheme likely to have a significant effect on European site(s)?
		Calcareous rocky slopes with chasmophytic vegetation Siliceous rocky slopes with chasmophytic vegetation Old sessile oak woods with <i>Ilex</i> and <i>Blechnum</i> in the British Isles Marsh saxifrage <i>Saxifraga hirculus</i>				
	SPA (0.25km)	Assemblages of breeding birds-upland moorland and grassland breeding birds with waterbodies. Species include common sandpiper, curlew and ringed plover. Golden Plover Pluvialis apricaria Hen harrier Circus cyaneus Merlin Falco columbarius Peregrine Falco peregrinus Dunlin Calidris alpina schinzii	There is no construction related to this option and no operational impacts have been identified. The Moors are upstream of the impacted reach. The gradients between the moor and the valley are sufficiently steep that there would be no hydrodynamic connectivity between channel and the moor, particularly during dry conditions.	None	None	No
North Area Reservoir 11	North Pennine Moors SPA (0.68km)	Assemblages of breeding birds-upland moorland and grassland breeding birds with waterbodies. Species include common sandpiper, curlew and ringed plover. Golden Plover Pluvialis apricaria Hen harrier Circus cyaneus	There is no construction related to this option and no operational impacts have been identified. The Moors are upstream of the impacted reach. The gradients between the moor and the valley are sufficiently steep that there would be no hydrodynamic connectivity between channel and the moor, particularly during dry conditions.	None	None	No

Option(s)	European Site within zone of minor, moderate or major hydrological impact ¹⁶	Qualifying features (European sites)		Potential likely significant effect of scheme on European site(s) alone?	Effect in combination with other options, plans and projects?	Is scheme likely to have a significant effect on European site(s)?
		Merlin <i>Falco columbarius</i> Peregrine <i>Falco peregrinus</i> Dunlin <i>Calidris alpina schinzii</i>				
River Abstractions	S				ı	
Ouse increased	SAC (7.1km)	North Atlantic wet heaths with Erica tetralix European dry heath	There is no construction related to this option and no operational impacts have been identified. The SAC is a sufficient distance from the impacted reach that there would be no hydrodynamic connectivity between channel and the moor, particularly during dry conditions.	None	None	No
		Sandbanks which are slightly covered by sea water all the time Estuaries Mudflats and sandflats not covered by seawater at low tide	Any reduction in freshwater flows could potentially affect qualifying interests for which Humber Estuary is designated, specifically river and sea lamprey (entrainment, attractant flows, dissolved oxygen etc). The potential impact associated with entrainment has been addressed by the installation of	None	None	No

_

¹⁷ Although outside of the buffer zone (10km radius), this has been included as the River Ouse discharges into the Humber Estuary EMS.

Option(s)	European Site within zone of minor, moderate or major hydrological impact ¹⁶		features/main habitats?	effect of	Effect in combination with other options, plans and projects?	Is scheme likely to have a significant effect on European site(s)?
		Annual vegetation of drift lines	permanent fish screens and this will negate any likely significant effect on designated species. Extensive work undertaken by YWSL and signed off by Natural England and the Environment Agency has shown that cumulative impacts of drought options [for implementation in the first two years of drought] would have no adverse effect on the integrity of the European site. It therefore follows that this option would individually have no adverse effect ¹⁸ .			
	Humber Estuary SPA (>10km)	Wigeon <i>Anas penelope</i>	Any reduction in freshwater flows could potentially affect qualifying interests for which Humber Estuary is designated.	None	None	No

¹⁸ Scott Wilson (2011). Yorkshire Water Drought Plan: Assessment of Possible Impact on Humber Estuary SPA/SAC. Final Report Revision 2 February 2011. Report for Yorkshire Water.

Option(s)	within zone of minor, moderate or major hydrological impact ¹⁶	Qualifying features (European sites)	features/main habitats?	European site(s) alone?	combination with other options, plans and projects?	Is scheme likely to have a significant effect on European site(s)?
		Mallard Anas platyrhynchos Ruddy turnstone Arenaria interpres Pochard Aythya ferina Great Bittern Botaurus stellaris Dark bellied brent goose Branta bernicla bernicla A067 Goldeneye Bucephala clangula Sanderling Calidris alba Dunlin Calidris alpina alpina Red Knot Calidris canutus Ringed plover Charadrius hiaticula Eurasian Marsh harrier Circus aeruginosus Hen harrier Circus cyaneus Oystercatcher Haematopus ostralegus Bar tailed godwit Limosa lapponica Black tailed godwit Limosa limosa islandica Curlew Numenius arquata Whimbrel Numenius phaeopus Ruff Philomachus pugnax European Golden plover Pluvialis	Extensive work undertaken by YWSL and signed off by Natural England and the Environment Agency has shown that cumulative impacts of all drought options [for implementation in the first two years of drought] would have no adverse effect on the integrity of the European site. It therefore follows that this <i>option</i> would individually have no adverse effect ¹⁴ .			
		apricaria Grey plover <i>Pluvialis squatarola</i>				

Option(s)	European Site within zone of minor, moderate or major hydrological impact ¹⁶		Potential for effects on qualifying features/main habitats?	likely significant effect of	Effect in combination with other options, plans and projects?	Is scheme likely to have a significant effect on European site(s)?
		Pied avocet Recurvirostra avosetta Little tern Sterna albifrons Common Shelduck Tadorna tadorna Common greenshank Tringa nebularia Common Redshank Tringa totanus Lapwing Vanellus vanellus scaup Aythya marila golden plover Pluvialis apricaria knot Calidris canutus				
		Ramsar Criterion 1 The site is a representative example of a near-natural estuary with the following component habitats; dune systems and humid dune slacks, estuarine waters, intertidal mud and sand flats, saltmarshes, and coastal brackish/saline lagoons. Ramsar Criterion 3 The Humber Estuary Ramsar site supports a breeding colony of grey seals Halichoerus grypus at Donna Nook. It is the second largest grey seal colony in England and the furthest south regular breeding site on the east coast. The dune slacks at Saltfleetby-Theddlethorpe on the southern	There is no construction related to this option and no operational impacts have been identified Any reduction in freshwater flows could potentially affect qualifying interests for which Humber Estuary is designated, specifically river and sea lamprey (entrainment, attractant flows, dissolved oxygen etc). Extensive work undertaken by YWSL and signed off by Natural England and the Environment Agency has shown that cumulative impacts of all drought options [for implementation in the first two years of drought] would have no adverse effect on the integrity of the European site. It therefore follows that this option would individually have no adverse effect ¹⁴ .	None	None	No

Option(s)	European Site within zone of minor, moderate or major hydrological impact ¹⁶		Potential for effects on qualifying features/main habitats?	likely significant effect of	Effect in combination with other options, plans and projects?	Is scheme likely to have a significant effect on European site(s)?
		extremity of the Ramsar site are the most north-easterly breeding site in Great Britain of the natterjack toad <i>Bufo calamita</i> .				
		Ramsar Criterion 5 Assemblages of international importance: 153,934 waterfowl, non-breeding season (5 year peak mean 1996/97-2000/2001)				
		Ramsar Criterion 6				
		12 Species/populations occurring at levels of international importance.				
		Ramsar Criterion 8				
		The Humber Estuary acts as an important migration route for both river lamprey Lampetra fluviatilis and sea lamprey Petromyzon marinus between coastal waters and their spawning areas.				
Ure increased abstraction	North Pennine Moors SAC (3.2km)	Northern Atlantic wet heaths with <i>Erica</i> tetralix European dry heaths Juniperus communis formations on heaths or calcareous grasslands Calaminarian grasslands of the	There is no construction related to this option and no operational impacts have been identified. The Moors are upstream of the impacted reach. The gradients between the moor and the valley are sufficiently steep that there would be no hydrodynamic connectivity between channel and	None	None	No

Option(s)	European Site within zone of minor, moderate or major hydrological impact ¹⁶	Qualifying features (European sites)	features/main habitats?	Potential likely significant effect of scheme on European site(s) alone?	combination with other options, plans and projects?	Is scheme likely to have a significant effect on European site(s)?
		Violetalia calaminariae	the moor, particularly during dry conditions.			
		Siliceous alpine and boreal grasslands				
		Semi-natural dry grasslands and scrubland facies: on calcareous substrates (Festuco-Brometalia)				
		Blanket bogs				
		Petrifying springs with tufa formation (Cratoneurion)				
		Alkaline fens				
		Siliceous scree of the montane to snow levels (Androsacetalia alpinae and Galeopsietalia ladani)				
		Calcareous rocky slopes with chasmophytic vegetation				
		Siliceous rocky slopes with chasmophytic vegetation				
		Old sessile oak woods with <i>Ilex</i> and <i>Blechnum</i> in the British Isles				
		Marsh saxifrage Saxifraga hirculus				
	North Pennine Moors SPA (0.25km)	Assemblages of breeding birds-upland moorland and grassland breeding birds with waterbodies. Species include common sandpiper, curlew and ringed plover. Golden Plover <i>Pluvialis apricaria</i>	There is no construction related to this option and no operational impacts have been identified. The Moors are upstream of the impacted reach. The gradients between the moor and the valley are sufficiently steep that there would be no hydrodynamic connectivity between channel and	None	None	No

Option(s)	European Site within zone of minor, moderate or major hydrological impact ¹⁶	Qualifying features (European sites)	features/main habitats?	Potential likely significant effect of scheme on European site(s) alone?	Effect in combination with other options, plans and projects?	Is scheme likely to have a significant effect on European site(s)?
		Hen harrier <i>Circus cyaneus</i> Merlin <i>Falco columbarius</i> Peregrine <i>Falco peregrinus</i> Dunlin <i>Calidris alpina schinzii</i>	the moor, particularly during dry conditions.			
	(>10km ¹⁹)	Sandbanks which are slightly covered by sea water all the time Estuaries Mudflats and sandflats not covered by seawater at low tide Coastal lagoons Annual vegetation of drift lines Salicornia and other annuals colonising mud and sand Atlantic salt meadows (Glauco-Puccinellietalia maritimae) Embryonic shifting dunes	Any reduction in freshwater flows could potentially affect qualifying interests for which Humber Estuary is designated, specifically river and sea lamprey (entrainment, attractant flows, dissolved oxygen etc). The potential impact associated with entrainment has been addressed by the installation of permanent fish screens and this will negate any likely significant effect on designated species. Extensive work undertaken by YWSL and signed off by Natural England and the Environment Agency has shown that cumulative impacts of drought options [for implementation in the first two years of drought] would have no adverse effect on the integrity of the European site. It	None	None	No

[.]

¹⁹ Although outside of the buffer zone (10km radius), this has been included as the River Ure discharges into the Humber Estuary EMS.

Option(s)	European Site within zone of minor, moderate or major hydrological impact ¹⁶	Qualifying features (European sites)	Potential for effects on qualifying features/main habitats?	Potential likely significant effect of scheme on European site(s) alone?	Effect in combination with other options, plans and projects?	Is scheme likely to have a significant effect on European site(s)?
		Shifting dunes along the shoreline with Ammophila arenaria ("white dunes") Fixed dunes with herbaceous vegetation ("grey dunes") Dunes with Hippophae rhamnoides Sea lamprey Petromyzon marinus River lamprey Lampetra fluviatilis Grey seal Halichoerus grypus	therefore follows that this option would individually have no adverse effect ²⁰ .			
	Humber Estuary SPA (>10km)	Teal Anas crecca Wigeon Anas penelope Mallard Anas platyrhynchos Ruddy turnstone Arenaria interpres Pochard Aythya ferina Great Bittern Botaurus stellaris Dark bellied brent goose Branta bernicla bernicla Goldeneye Bucephala clangula Sanderling Calidris alba Dunlin Calidris alpina alpina	Any reduction in freshwater flows could potentially affect qualifying interests for which Humber Estuary is designated. Extensive work undertaken by YWSL and signed off by Natural England and the Environment Agency has shown that cumulative impacts of all drought options [for implementation in the first two years of drought] would have no adverse effect on the integrity of the European site. It therefore follows that this <i>option</i> would individually have no adverse effect ¹⁴ .	None	None	No

[.]

²⁰ Scott Wilson (2011). Yorkshire Water Drought Plan: Assessment of Possible Impact on Humber Estuary SPA/SAC. Final Report Revision 2 February 2011. Report for Yorkshire Water.

Option(s)	European Site within zone of minor, moderate or major hydrological impact ¹⁶		features/main habitats?	Potential likely significant effect of scheme on European site(s) alone?	Is scheme likely to have a significant effect on European site(s)?
		Red Knot Calidris canutus			
		Ringed plover Charadrius hiaticula			
		Eurasian Marsh harrier Circus aeruginosus			
		Hen harrier Circus cyaneus			
		Oystercatcher Haematopus ostralegus			
		Bar tailed godwit Limosa lapponica			
		Black tailed godwit <i>Limosa limosa</i> islandica			
		Curlew Numenius arquata			
		Whimbrel Numenius phaeopus			
		Ruff Philomachus pugnax			
		European Golden plover <i>Pluvialis</i> apricaria			
		Grey plover Pluvialis squatarola			
		Pied avocet Recurvirostra avosetta			
		Little tern Sterna albifrons			
		Common Shelduck Tadorna tadorna			
		Common greenshank Tringa nebularia			
		Common Redshank Tringa totanus			
		Lapwing Vanellus vanellus			
		scaup Aythya marila			
		golden plover Pluvialis apricaria			
		knot Calidris canutus			

within minor	n zone of r, moderate or r hydrological		features/main habitats?	likely significant effect of	combination with other options, plans and projects?	Is scheme likely to have a significant effect on European site(s)?
	SAR (>10km)	a near-natural estuary with the following component habitats; dune systems and humid dune slacks, estuarine waters, intertidal mud and sand flats, saltmarshes, and coastal brackish/saline lagoons. Ramsar Criterion 3 The Humber Estuary Ramsar site supports a breeding colony of grey seals Halichoerus grypus at Donna Nook. It is the second largest grey seal	and no operational impacts have been identified Any reduction in freshwater flows could potentially affect qualifying interests for which Humber Estuary is designated, specifically river and sea lamprey (entrainment, attractant flows, dissolved oxygen etc). Extensive work undertaken by YWSL and signed off by Natural England and the Environment Agency has shown that cumulative impacts of all drought options [for implementation in the first two years of drought] would have no adverse effect on the integrity of the European site. It therefore follows that this option would individually have no adverse effect ¹⁴ .	None	None	No

Option(s)	European Site within zone of minor, moderate or major hydrological impact ¹⁶	Qualifying features (European sites)	features/main habitats?	Potential likely significant effect of scheme on European site(s) alone?	Effect in combination with other options, plans and projects?	Is scheme likely to have a significant effect on European site(s)?
		Ramsar Criterion 6 12 Species/populations occurring at levels of international importance. Ramsar Criterion 8 The Humber Estuary acts as an important migration route for both river lamprey Lampetra fluviatilis and sea lamprey Petromyzon marinus between coastal waters and their spawning areas.				
Wharfe increased abstraction	SPA (1.40km)	Assemblages of breeding birds-upland moorland and grassland breeding birds with waterbodies. Species include common sandpiper, curlew and ringed plover. Golden Plover Pluvialis apricaria Hen harrier Circus cyaneus Merlin Falco columbarius Peregrine Falco peregrinus Dunlin Calidris alpina schinzii	There is no construction related to this option and no operational impacts have been identified. The Moors are upstream of the impacted reach. The gradients between the moor and the valley are sufficiently steep that there would be no hydrodynamic connectivity between channel and the moor, particularly during dry conditions.	None	None	No
	North Pennine Moors SAC (1.40km)	Northern Atlantic wet heaths with <i>Erica</i> tetralix European dry heaths Juniperus communis formations on		None	None	No

Option(s)	European Site within zone of minor, moderate or major hydrological impact ¹⁶		Potential for effects on qualifying features/main habitats?	likely significant effect of	Effect in combination with other options, plans and projects?	Is scheme likely to have a significant effect on European site(s)?
		heaths or calcareous grasslands				
		Calaminarian grasslands of the Violetalia calaminariae				
		Siliceous alpine and boreal grasslands				
		Semi-natural dry grasslands and scrubland facies: on calcareous substrates (Festuco-Brometalia)				
		Blanket bogs				
		Petrifying springs with tufa formation (Cratoneurion)				
		Alkaline fens				
		Siliceous scree of the montane to snow levels (<i>Androsacetalia alpinae</i> and <i>Galeopsietalia ladani</i>)				
		Calcareous rocky slopes with chasmophytic vegetation				
		Siliceous rocky slopes with chasmophytic vegetation				
		Old sessile oak woods with <i>Ilex</i> and <i>Blechnum</i> in the British Isles				
		Saxifraga hirculus				
		Marsh saxifrage Saxifraga hirculus				
	Peak District Moors	Short eared owl Asio flammeus	There is no construction related to this option	None	None	No
	(South Fellinie	Merlin Falco columbarius	and no operational impacts have been identified. The Moors are upstream of the impacted reach.			
	Moors Phase 2) SPA	Golden plover <i>Pluvialis apricaria</i> Merlin <i>Falco columbarius</i> Peregrine <i>Falco peregrinus</i>	The gradients between the moor and the valley are sufficiently steep that there would be no			

Option(s)	European Site within zone of minor, moderate or major hydrological impact ¹⁶	Qualifying features (European sites)	Potential for effects on qualifying features/main habitats?	Potential likely significant effect of scheme on European site(s) alone?	Effect in combination with other options, plans and projects?	Is scheme likely to have a significant effect on European site(s)?
		Dunlin Calidris alpina schinzii	hydrodynamic connectivity between channel and			
	South Pennine Moors SAC (1.20km)	Northern Atlantic wet heaths with <i>Erica</i> tetralix	the moor, particularly during dry conditions.	None	None	No
		European dry heaths				
		Blanket bogs				
		Transition mires and quaking bogs				
		Old sessile oak woods with <i>Ilex</i> and <i>Blechnum</i> in the British Isles				
		Sandbanks which are slightly covered	Any reduction in freshwater flows could	None	None	No
	(>10km ²¹)	by sea water all the time	potentially affect qualifying interests for which			
		Estuaries	Humber Estuary is designated, specifically river and sea lamprey (entrainment, attractant flows,			
		Mudflats and sandflats not covered by	dissolved oxygen etc).			
		seawater at low tide	The potential impact associated with entrainment			
		Coastal lagoons	has been addressed by the installation of permanent fish screens and this will negate any			
		Annual vegetation of drift lines	likely significant effect on designated species.			
		Salicornia and other annuals colonising mud and sand	Extensive work undertaken by YWSL and signed off by Natural England and the Environment			
		Atlantic salt meadows (Glauco- Puccinellietalia maritimae)	Agency has shown that cumulative impacts of drought options [for implementation in the first two years of drought] would have no adverse effect on the integrity of the European site. It			

²¹ Although outside of the buffer zone (10km radius), this has been included as the River Wharfe discharges into the Humber Estuary EMS.

Option(s)	European Site within zone of minor, moderate or major hydrological impact ¹⁶	Qualifying features (European sites)	Potential for effects on qualifying features/main habitats?	Potential likely significant effect of scheme on European site(s) alone?	Effect in combination with other options, plans and projects?	Is scheme likely to have a significant effect on European site(s)?
		Embryonic shifting dunes Shifting dunes along the shoreline with Ammophila arenaria ("white dunes") Fixed dunes with herbaceous vegetation ("grey dunes") Dunes with Hippophae rhamnoides Sea lamprey Petromyzon marinus River lamprey Lampetra fluviatilis Grey seal Halichoerus grypus	therefore follows that this option would individually have no adverse effect ²² .			
	Humber Estuary SPA (>10km)	Teal Anas crecca Wigeon Anas penelope Mallard Anas platyrhynchos Ruddy turnstone Arenaria interpres Pochard Aythya ferina Great Bittern Botaurus stellaris Dark bellied brent goose Branta bernicla	Any reduction in freshwater flows could potentially affect qualifying interests for which Humber Estuary is designated. Extensive work undertaken by YWSL and signed off by Natural England and the Environment Agency has shown that cumulative impacts of all drought options [for implementation in the first two years of drought] would have no adverse effect on the integrity of the European site. It therefore follows that this option would	None	None	No

²² Scott Wilson (2011). Yorkshire Water Drought Plan: Assessment of Possible Impact on Humber Estuary SPA/SAC. Final Report Revision 2 February 2011. Report for Yorkshire Water.

Option(s)	European Site within zone of minor, moderate or major hydrological impact ¹⁶			Potential likely significant effect of scheme on European site(s) alone?	combination with other options, plans and projects?	Is scheme likely to have a significant effect on European site(s)?
		Goldeneye Bucephala clangula	individually have no adverse effect ¹⁴ .			
		Sanderling Calidris alba				
		Dunlin Calidris alpina alpina				
		Red Knot Calidris canutus				
		Ringed plover Charadrius hiaticula				
		Eurasian Marsh harrier <i>Circus</i> aeruginosus				
		Hen harrier Circus cyaneus				
		Oystercatcher Haematopus ostralegus				
		Bar tailed godwit Limosa lapponica				
		Black tailed godwit <i>Limosa limosa</i> islandica				
		Curlew Numenius arquata				
		Whimbrel Numenius phaeopus				
		Ruff Philomachus pugnax				
		European Golden plover <i>Pluvialis</i> apricaria				
		Grey plover Pluvialis squatarola				
		Pied avocet Recurvirostra avosetta				
		Little tern Sterna albifrons				
		Common Shelduck Tadorna tadorna				
		Common greenshank Tringa nebularia				
		Common Redshank Tringa totanus				
		Lapwing Vanellus vanellus				

Option(s) European Site within zone of minor, moderate major hydrologic impact ¹⁶			Potential likely significant effect of scheme on European site(s) alone?	Effect in combination with other options, plans and projects?	Is scheme likely to have a significant effect on European site(s)?
	scaup Aythya marila				
	golden plover <i>Pluvialis apricaria</i>				
	knot Calidris canutus				
Humber Estuary RAMSAR (>10km)		There is no construction related to this option and no operational impacts have been identified Any reduction in freshwater flows could potentially affect qualifying interests for which Humber Estuary is designated, specifically river and sea lamprey (entrainment, attractant flows, dissolved oxygen etc). Extensive work undertaken by YWSL and signed off by Natural England and the Environment Agency has shown that cumulative impacts of all drought options [for implementation in the first two years of drought] would have no adverse effect on the integrity of the European site. It therefore follows that this option would individually have no adverse effect ¹⁴ .	None	None	No

Option(s)	European Site within zone of minor, moderate or major hydrological impact ¹⁶	Qualifying features (European sites)	Potential for effects on qualifying features/main habitats?	Potential likely significant effect of scheme on European site(s) alone?	Effect in combination with other options, plans and projects?	Is scheme likely to have a significant effect on European site(s)?
		calamita. Ramsar Criterion 5 Assemblages of international importance: 153,934 waterfowl, nonbreeding season (5 year peak mean 1996/97-2000/2001) Ramsar Criterion 6 12 Species/populations occurring at levels of international importance. Ramsar Criterion 8 The Humber Estuary acts as an important migration route for both river lamprey Lampetra fluviatilis and sea lamprey Petromyzon marinus between coastal waters and their spawning areas.				
Hull increased abstraction	Humber Estuary SAC/SPA/ RAMSAR (<1km)	As above	There is no construction related to this option and no operational impacts have been identified. Reductions in freshwater flows to the Humber Estuary from the River Hull would not affect any qualifying interests for which the Estuary is designated a SAC/SPA/Ramsar. The River Hull discharges to the estuary through natural gravity flow (there is normally no barrier unless the tidal gate is lowered), at a location	None	Yes	No

Option(s)	European Site within zone of minor, moderate or major hydrological impact ¹⁶	Qualifying features (European sites)		Potential likely significant effect of scheme on European site(s) alone?	Effect in combination with other options, plans and projects?	Is scheme likely to have a significant effect on European site(s)?
			where impacts on designated habitats would not occur, through the docks of Kingston upon Hull. A recent review made no reference to the River Hull as an important river for lamprey populations; unlike the Ouse, Derwent and Trent catchments ²³ .			
Wharfe annual abstraction increase	North Pennine Moors SPA (1.40km)	Assemblages of breeding birds-upland moorland and grassland breeding birds with waterbodies. Species include common sandpiper, curlew and ringed plover. Golden Plover Pluvialis apricaria Hen harrier Circus cyaneus Merlin Falco columbarius Peregrine Falco peregrinus Dunlin Calidris alpina schinzii	There is no construction related to this option and no operational impacts have been identified. The Moors are upstream of the impacted reach. The gradients between the moor and the valley are sufficiently steep that there would be no hydrodynamic connectivity between channel and the moor, particularly during dry conditions.	None	None	No
	North Pennine Moors SAC (1.40km)	Northern Atlantic wet heaths with <i>Erica tetralix</i> European dry heaths Juniperus communis formations on heaths or calcareous grasslands Calaminarian grasslands of the		None	None	No

²³ APEM (2007). Review of information on lamprey populations in the Humber Basin.

wi mi ma	uropean Site ithin zone of ninor, moderate or najor hydrological npact ¹⁶	, , ,	features/main habitats?	Potential likely significant effect of scheme on European site(s) alone?	combination with other options, plans and projects?	Is scheme likely to have a significant effect on European site(s)?
		Violetalia calaminariae				
		Siliceous alpine and boreal grasslands				
		Semi-natural dry grasslands and scrubland facies: on calcareous substrates (Festuco-Brometalia)				
		Blanket bogs				
		Petrifying springs with tufa formation (Cratoneurion)				
		Alkaline fens				
		Siliceous scree of the montane to snow levels (<i>Androsacetalia alpinae</i> and <i>Galeopsietalia ladani</i>)				
		Calcareous rocky slopes with chasmophytic vegetation				
		Siliceous rocky slopes with chasmophytic vegetation				
		Old sessile oak woods with <i>Ilex</i> and <i>Blechnum</i> in the British Isles				
		Saxifraga hirculus				
		Marsh saxifrage Saxifraga hirculus				
Pe	eak District Moors	Short eared owl Asio flammeus	There is no construction related to this option	None	None	No
(S	South Pennine	Merlin <i>Falco columbariu</i> s	and no operational impacts have been identified. The Moors are upstream of the impacted reach.			
	Inore Phase 2) SPA	Golden plover <i>Pluvialis apricaria</i>	The gradients between the moor and the valley			
	.20km)	Merlin <i>Falco columbarius</i>	are sufficiently steep that there would be no			
	(1.ZUNII)	Peregrine Falco peregrinus Dunlin Calidris alpina schinzii	hydrodynamic connectivity between channel and the moor, particularly during dry conditions.			

Option(s)	European Site within zone of minor, moderate or major hydrological impact ¹⁶	Qualifying features (European sites)	features/main habitats?	likely significant effect of	Effect in combination with other options, plans and projects?	Is scheme likely to have a significant effect on European site(s)?
	SAC (1.20km)	Northern Atlantic wet heaths with <i>Erica</i> tetralix European dry heaths Blanket bogs Transition mires and quaking bogs Old sessile oak woods with <i>Ilex</i> and <i>Blechnum</i> in the British Isles		None	None	No
	(>10km ²⁴)	Sandbanks which are slightly covered by sea water all the time Estuaries Mudflats and sandflats not covered by seawater at low tide Coastal lagoons Annual vegetation of drift lines Salicornia and other annuals colonising mud and sand Atlantic salt meadows (Glauco-Puccinellietalia maritimae) Embryonic shifting dunes	There is no construction related to this option and no operational impacts have been identified. The drought permit would increase the daily average abstraction at Lobwood by ~23.6Ml/d (an indicative value that would be confirmed at time of application) which would otherwise be constrained by the annual licence total. This would affect river flows at moderate and higher flows. At most this would be up to a 5% reduction in flow at moderate flows (flows greater than 389Ml/d at Addingham gauge), proportionally less at higher flows and no change at low flows where these are supported by regulation releases. The extent considered is from the intake to the tidal limit of the river at Ulleskelf, North Yorkshire, 72km of the River	None	None	No

_

²⁴ Although outside of the buffer zone (10km radius), this has been included as the River Wharfe discharges into the Humber Estuary EMS.

Option(s)	European Site within zone of minor, moderate or major hydrological impact ¹⁶		Potential for effects on qualifying features/main habitats?	Potential likely significant effect of scheme on European site(s) alone?	Effect in combination with other options, plans and projects?	Is scheme likely to have a significant effect on European site(s)?
		Shifting dunes along the shoreline with Ammophila arenaria ("white dunes")	Wharf. The magnitude of effect is considered indiscernible (i.e. negligible), when compared			
		, , , , , , , , , , , , , , , , , , , ,	with the range of winter flows in the river, and			
		Fixed dunes with herbaceous vegetation ("grey dunes")	freshwater flows into the estuary will not be affected.			
		Dunes with Hippophae rhamnoides				
		Sea lamprey Petromyzon marinus				
		River lamprey Lampetra fluviatilis				
		Grey seal Halichoerus grypus				
	Humber Estuary SPA	Teal Anas crecca		None	None	No
	(>10km)	Wigeon <i>Anas penelope</i>				
		Mallard <i>Anas platyrhynchos</i>				
		Ruddy turnstone Arenaria interpres				
		Pochard Aythya ferina				
		Great Bittern Botaurus stellaris				
		Dark bellied brent goose <i>Branta</i> bernicla bernicla				
		Goldeneye <i>Bucephala clangula</i>				
		Sanderling <i>Calidris alba</i>				
		Dunlin <i>Calidris alpina alpina</i>				
		Red Knot Calidris canutus				
		Ringed plover Charadrius hiaticula				

 within zone of minor, moderate or major hydrological impact ¹⁶		features/main habitats?	Potential likely significant effect of scheme on European site(s) alone?	combination with other options, plans and projects?	Is scheme likely to have a significant effect on European site(s)?
	Eurasian Marsh harrier Circus				
	aeruginosus				
	Hen harrier Circus cyaneus				
	Oystercatcher Haematopus ostralegus				
	Bar tailed godwit Limosa lapponica				
	Black tailed godwit Limosa limosa islandica				
	Curlew Numenius arquata				
	Whimbrel Numenius phaeopus				
	Ruff Philomachus pugnax				
	European Golden plover <i>Pluvialis</i> apricaria				
	Grey plover Pluvialis squatarola				
	Pied avocet Recurvirostra avosetta				
	Little tern Sterna albifrons				
	Common Shelduck Tadorna tadorna				
	Common greenshank Tringa nebularia				
	Common Redshank Tringa totanus				
	Lapwing Vanellus vanellus				
	scaup Aythya marila				
	golden plover <i>Pluvialis apricaria</i>				
	knot <i>Calidris canutus</i>				
	Ramsar Criterion 1 The site is a representative example of		None	None	No

Option(s)	European Site within zone of minor, moderate or major hydrological impact ¹⁶		features/main habitats?	Potential likely significant effect of scheme on European site(s) alone?	combination with other options, plans and projects?	Is scheme likely to have a significant effect on European site(s)?
		a near-natural estuary with the following component habitats; dune systems and humid dune slacks, estuarine waters, intertidal mud and sand flats, saltmarshes, and coastal brackish/saline lagoons.				
		Ramsar Criterion 3 The Humber Estuary Ramsar site supports a breeding colony of grey seals <i>Halichoerus grypus</i> at Donna Nook. It is the second largest grey seal colony in England and the furthest south regular breeding site on the east coast. The dune slacks at Saltfleetby-Theddlethorpe on the southern extremity of the Ramsar site are the most north-easterly breeding site in Great Britain of the natterjack toad <i>Bufo calamita</i> .				
		Ramsar Criterion 5 Assemblages of international importance: 153,934 waterfowl, non-breeding season (5 year peak mean 1996/97-2000/2001) Ramsar Criterion 6				

Option(s)	European Site within zone of minor, moderate or major hydrological impact ¹⁶	Qualifying features (European sites)	Potential for effects on qualifying features/main habitats?	Potential likely significant effect of scheme on European site(s) alone?	combination with other options, plans and projects?	Is scheme likely to have a significant effect on European site(s)?
		12 Species/populations occurring at levels of international importance. Ramsar Criterion 8 The Humber Estuary acts as an important migration route for both river lamprey Lampetra fluviatilis and sea lamprey Petromyzon marinus between coastal waters and their spawning areas.				
annual abstraction increase	River Derwent SAC (<1km)	Water courses of plain to montane levels with the Ranunculion fluitantis and Callitricho-Batrachion vegetation River lamprey Lampetra fluviatilis Sea lamprey Petromyzon marinus Bullhead Cottus gobio Otter Lutra lutra	In hydrological terms a 13-20Ml/d increase in daily average flows (assessed as up to 20Ml/d and would be confirmed at time of application) is a potentially positive impact as is it changes flow in the direction of a more natural flow regime for the lower River Derwent (when compared with Buttercrambe flow gauge). The extent considered is from Elvington intake to Loftsome Bridge intake, 24km of the River Derwent.	None	None	No
	Lower Derwent Valley SAC (<1km) Lower Derwent Valley SPA (<1km)	Lowland hay meadows (Alopecurus pratensis, Sanguisorba officinalis) Alluvial forests with Alnus glutinosa and Fraxinus excelsior (Alno-Padion, Alnion incanae, Salicion albae) Otter Lutra lutra Corncrake Crex crex, Ruff Philomachus pugnax	indiscernible (i.e. negligible), when compared with the range of winter flows in the river, and in the context of daily variability. Furthermore, where there is significant sub-daily differences in flow, as caused by the Barmby Barrage (at least from Bubwith Bridge some 16.5km downstream	None	None	No No

Option(s)	European Site within zone of minor, moderate or major hydrological impact ¹⁶		features/main habitats?	Potential likely significant effect of scheme on European site(s) alone?	combination with other options, plans and projects?	Is scheme likely to have a significant effect on European site(s)?
		Spotted Crake Porzana porzana				
		Bewick's Swan Cygnus columbianus bewickii				
		Bittern Botaurus stellaris				
		Golden Plover Pluvialis apricaria				
		Teal Anas crecca				
		Over winter, the area regularly supports 39,936 individual waterfowl (5 year peak mean 1991/2 - 1995/6) including: Lapwing Vanellus vanellus, Pochard Aythya ferina, Shoveler Anas clypeata, Mallard Anas platyrhynchos, Wigeon Anas penelope, Teal Anas crecca, Ruff Philomachus pugnax, Golden Plover Pluvialis apricaria, Bewick's Swan Cygnus columbianus bewickii, Bittern Botaurus stellaris.				
	Lower Derwent Valley Ramsar (<1km)	Ramsar Criterion 1 The site represents one of the most important examples of traditionally managed species-rich alluvial flood meadow habitat remaining in the UK and they play a substantial role in the hydrological and ecological functioning of the Humber basin.		None	None	No

Option(s)	European Site within zone of minor, moderate or major hydrological impact ¹⁶		features/main habitats?	Potential likely significant effect of scheme on European site(s) alone?	combination	Is scheme likely to have a significant effect on European site(s)?
		Ramsar Criterion 2 The site has a rich assemblage of wetland invertebrates including 16 species of dragonfly and damselfly, 15 British Red Data Book wetland invertebrates and is the only known site in GB for the leafhopper Cicadula ornata.				
		Ramsar Criterion 4 The site qualifies as a staging post for passage birds in spring, with nationally important numbers of ruff <i>Philomachus pugnax</i> and whimbrel <i>Numenius phaeopus</i> .				
		Ramsar Criterion 5 The site supports an internationally important assemblage of waterfowl in the winter with 31,942 waterfowl.				
		Ramsar Criterion 6 The site supports Eurasian wigeon Anas penelope and Eurasian teal Anas				

Option(s)	European Site within zone of minor, moderate or major hydrological impact ¹⁶	Qualifying features (European sites)	Potential for effects on qualifying features/main habitats?	Potential likely significant effect of scheme on European site(s) alone?	Effect in combination with other options, plans and projects?	Is scheme likely to have a significant effect on European site(s)?
		crecca at levels of international importance during the winter.				
Long-term option	ns					
East Yorkshire Groundwater Option 2	Skipwith Common SAC (8.7km)	Northern Atlantic wet heaths with <i>Erica tetralix</i> European dry heaths Water courses of plain to montane	Hydrological impacts of the option are unlikely to influence the designated site. Impacts resulting from this are unlikely to lead to significant effects	None	No	No
	(9.5km) levels with the and Callitrich River lamprey Bullhead Co.	levels with the Ranunculion fluitantis and Callitricho-Batrachion vegetation River lamprey Lampetra fluviatilis				
		Sea lamprey Petromyzon marinus Bullhead Cottus gobio Otter Lutra lutra				
	Lower Derwent Valley SAC (>10km)	Lowland hay meadows (Alopecurus pratensis, Sanguisorba officinalis) Alluvial forests with Alnus glutinosa and Fraxinus excelsior (Alno-Padion, Alnion incanae, Salicion albae) Otter Lutra lutra				
	Lower Derwent Valley SPA (>10km)	Corncrake Crex crex, Ruff Philomachus pugnax Spotted Crake Porzana porzana Bewick's Swan Cygnus columbianus bewickii Bittern Botaurus stellaris				

Option(s)	European Site within zone of minor, moderate or major hydrological impact ¹⁶	Qualifying features (European sites)	Potential for effects on qualifying features/main habitats?	Potential likely significant effect of scheme on European site(s) alone?	Effect in combination with other options, plans and projects?	Is scheme likely to have a significant effect on European site(s)?
		Golden Plover Pluvialis apricaria				
		Teal Anas crecca				
		Over winter, the area regularly supports 39,936 individual waterfowl (5 year peak mean 1991/2 - 1995/6) including: Lapwing Vanellus vanellus, Pochard Aythya ferina, Shoveler Anas clypeata, Mallard Anas platyrhynchos, Wigeon Anas penelope, Teal Anas crecca, Ruff Philomachus pugnax, Golden Plover Pluvialis apricaria, Bewick's Swan Cygnus columbianus bewickii, Bittern Botaurus stellaris.				
	Lower Derwent	Ramsar Criterion 1				
	Valley Ramsar (>10km)	The site represents one of the most important examples of traditionally managed species-rich alluvial flood meadow habitat remaining in the UK. The river and flood meadows play a substantial role in the hydrological and ecological functioning of the Humber Basin				
		Ramsar Criterion 2				
		The site has a rich assemblage of				
		wetland invertebrates including 16				
		species of dragonfly and damselfly, 15				

Option(s)	European Site within zone of minor, moderate or major hydrological impact ¹⁶	Qualifying features (European sites)	features/main habitats?	Potential likely significant effect of scheme on European site(s) alone?	Effect in combination with other options, plans and projects?	Is scheme likely to have a significant effect on European site(s)?
		British Red Data Book wetland invertebrates as well as a leafhopper, Cicadula ornata for which Lower Derwent Valley is the only known site in Great Britain.				
		Ramsar Criterion 4 The site qualifies as a staging post for passage birds in spring. Of particular note are the nationally important numbers of Ruff, <i>Philomachus pugnax</i> and Whimbrel, <i>Numenius phaeopus</i> .				
		Ramsar Criterion 5 Assemblages of international importance: Species with peak counts in winter: 31942 waterfowl (5 year peak mean 1998/99-2002/2003)				
		Ramsar Criterion 6 Two species/populations occurring at levels of international importance				
North Yorkshire Groundwater increased abstraction	North Pennine Dales Meadows SAC (4.8 km)	Mountain hay meadows Molinia meadows on calcareous, peaty of clayey-silt-laden soils (Molinion caeruleae)	The SAC is located between 4 and 6km from the borehole location. Despite being some distance from the abstraction point, there is uncertainty with regards to the extent to which additional drawdown may impact on the designated	Yes	No	Yes

Option(s)	European Site within zone of minor, moderate or major hydrological impact ¹⁶	Qualifying features (European sites)	Potential for effects on qualifying features/main habitats?	Potential likely significant effect of scheme on European site(s) alone?	Effect in combination with other options, plans and projects?	Is scheme likely to have a significant effect on European site(s)?
			habitats. As such, there is uncertainty with regards to the potential impacts on the designated features and whether these impacts are likely to be significant.			
Tees – Swale transfer	Moorhouse-Upper Teesdale SAC (~6.70km)	Hard oligo-mesotrophic waters with benthic vegetation of <i>Chara spp</i> . European dry heaths Alpine and Boreal heaths Juniperus communis formations on heaths or calcareous grasslands Calaminarian grasslands of the Violetalia Siliceous alpine and boreal grasslands Semi-natural dry grasslands and scrubland facies: on calcareous substrates (<i>Festuco-Brometalia</i>) Molinia meadows on calcareous, peaty or clayey-siltladen soils (<i>Molinion caeruleae</i>) Hydrophilous tall herb fringe communities of plains and of the montane to alpine levels Mountain hay meadows Blanket bogs Petrifying springs with tufa formation (Cratoneurion)	These designated sites incorporate Cow Green Reservoir and the Upper Tees. These sites are designated for moorland and upland habitats which would not be impacted by water level changes in the River Tees as a result of the transfer. At Cow Green Reservoir, all releases and associated water level drawdown would be within the bounds of the current abstraction licences. The licensed abstractions and associated reservoir releases and changes in water levels have been considered by the Habitats Directive Review of Consents process, which concluded there would be no adverse effect on the integrity of these European sites.	None	None	No

Option(s)	European Site within zone of minor, moderate or major hydrological impact ¹⁶	Qualifying features (European sites)	Potential for effects on qualifying features/main habitats?	Potential likely significant effect of scheme on European site(s) alone?	combination with other options, plans and projects?	Is scheme likely to have a significant effect on European site(s)?
		Alkaline fens				
		Alpine pioneer formations of the Caricion bicoloris-atrofuscae				
		Siliceous scree of the montane to snow levels (<i>Androsacetalia alpinae</i> and <i>Galeopsietalia ladani</i>)				
		Calcareous and calcshist screes of the montane to alpine levels (Thlaspietea rotundifolii)				
		Calcareous rocky slopes with chasmophytic vegetation				
		Siliceous rocky slopes with chasmophytic vegetation				
		Limestone pavements				
		Round mouthed whorl snail <i>Vertigo</i> genesii				
		Marsh saxifrage Saxifraga hirculus				
		Assemblages of breeding birds-upland moorland and grassland breeding birds with waterbodies. Species include common sandpiper, curlew and ringed plover.		None	None	No
		Golden Plover <i>Pluvialis apricaria</i>				
		Hen harrier Circus cyaneus				
		Merlin <i>Falco columbariu</i> s				

Option(s)	within zone of minor, moderate or major hydrological impact ¹⁶		Potential for effects on qualifying features/main habitats?	Potential likely significant effect of scheme on European site(s) alone?	Effect in combination with other options, plans and projects?	Is scheme likely to have a significant effect on European site(s)?
		Peregrine Falco peregrinus				
		Dunlin Calidris alpina schinzii				
	Humber estuary SAC/SPA/Ramsar (<1km)	As listed above	Transfer of water of potentially varying quality between catchments – Swale discharges to the Humber estuary via the Ouse. Water quality impacts on the Swale were deemed likely to be insignificant by the 2000 study. It follows that impacts of a much reduced transfer on the Humber Estuary would be negligible. At low flows (Q95), 42MI/d transferred from the Tees/Tyne would make up 0.3% of the flow discharging to the Humber Estuary.	None	None	No
Aire abstraction	SAC (<1km)	Northern Atlantic wet heaths with Erica tetralix European dry heaths Blanket bogs Transition mires and quaking bogs Old sessile oak woods with Ilex and Blechnum in the British Isles	The option requires the construction of a new river intake, a new pumping station, a break pressure tank, and a pipeline. The nearest designated site is <1km away from the proposed pipeline. However, the impacted reach and rest of the associated construction is >4km away and if best practice for the construction is followed for the intake, pumping station and break pressure tank, there should be no adverse impacts on noise or visual amenity. The construction will require minimal numbers of HGV lorries to transport the material. Transport will utilise the existing road network, however, the increase in vehicle numbers required for the	None	None	No

Option(s)	European Site within zone of minor, moderate or major hydrological impact ¹⁶	Qualifying features (European sites)	Potential for effects on qualifying features/main habitats?	likely significant effect of	Effect in combination with other options, plans and projects?	Is scheme likely to have a significant effect on European site(s)?
			construction of the scheme is considered to be negligible, and will be for a temporary period.			
			However, the proposed pipeline infrastructure required to support the option heads to the north of Baildon and Bingley within 500m of the SAC site. There is potential for impact upon the designated habitats during the construction phase as a result of dust generation.			
			The most sensitive floral species appear to be affected by dust deposition at levels above 1,000mg/m3/day ²⁵ . Guidance provided by the Institute of Air Quality Management ²⁶ specific to the assessment of dust from construction and demolition identifies that deposition could be an issue up to 50m from the boundary of the site and 50m from haulage routes used by construction vehicles for up to 500m from a large construction site, 200m from a medium construction site and 50m from a small construction site. As the construction activities			

_

²⁵ Design Manual for Roads and Bridges (2007) Volume 11, Section 3, Part 1, Air Quality. Appendix F. DMRB, May 2007.

²⁶ Institute of Air Quality Management (2014) Guidance on the assessment of dust from demolition and construction. IAQM, London,

w m	iuropean Site vithin zone of ninor, moderate or najor hydrological mpact ¹⁶	Qualifying features (European sites)	features/main habitats?	Potential likely significant effect of scheme on European site(s) alone?	combination with other options, plans and projects?	Is scheme likely to have a significant effect on European site(s)?
			associated with the new pipeline will mostly be related to the digging of a trench for a new pipeline, at the construction activities (based on the guidelines above) are considered to be sufficiently distanced from the site.			
S	South Pennine Moors	Short eared owl <i>Asio flammeus</i>	The operation of the proposed is unlikely to impact upon the site hydrologically, with the site located upstream in the catchment compared to the abstraction The option requires the construction of a new	Yes	None	No
	SPA (<1km)	Merlin <i>Falco columbarius</i> Golden plover <i>Pluvialis apricaria</i> Merlin <i>Falco columbarius</i>	river intake, a new pumping station, a break pressure tank, and a pipeline.	. • •		
		Peregrine Falco peregrinus Dunlin Calidris alpina schinzii	The nearest designated site is <1km away from the proposed pipeline. However, the impacted reach and rest of the associated construction is >4km away and if best practice for the construction is followed for the intake, pumping station and break pressure tank, there should be no adverse impacts visual amenity. The construction will require minimal numbers of HGV lorries to transport the material. Transport will utilise the existing road network, however, the increase in vehicle numbers required for the construction of the scheme is considered to be negligible, and will be for a temporary period. Taking into consideration the noise level			

Option(s)	European Site within zone of minor, moderate or major hydrological impact ¹⁶	Qualifying features (European sites)	features/main habitats?	Potential likely significant effect of scheme on European site(s) alone?	Effect in combination with other options, plans and projects?	Is scheme likely to have a significant effect on European site(s)?
			generated from general building activity (c. 122dB(A)) ²⁷ and considering the lowest noise level identified in appropriate guidance ²⁸ as likely to cause disturbance to bird species (50dB), it is concluded that noise impacts could be significant up to 1km from the boundary of the European site (precautionary). The operation of the proposed scheme is unlikely to impact upon the site hydrologically, with the site located upstream in the catchment compared to the abstraction.			
Ouse water treatment works extension	Strensall Common SAC (7.25km)	North Atlantic wet heaths with <i>Erica</i> tetralix European dry heaths	The option requires the construction of a new river intake and a new connection to the existing raw water main. The nearest designated site is 7.25km away and if best practice for the construction is followed, there should be no adverse impacts on noise or visual amenity. The construction will require minimal numbers of HGV lorries to transport the material. Transport will utilise the existing road network, however, the increase in vehicle numbers required for the construction of the scheme is considered to be	None	None	No

⁻

²⁷ British Standards Institute (BSI) (2009) BS5228 - Noise and Vibration Control on Construction and Open Sites. BSI, London.

²⁸ Environment Agency (2013) Bird Disturbance from Flood and Coastal Risk Management Construction Activities. Overarching Interpretive Summary Report. Prepared by Cascade Consulting and Institute of Estuarine and Coastal Studies

Option(s)	European Site within zone of minor, moderate or major hydrological impact ¹⁶	Qualifying features (European sites)	features/main habitats?	Potential likely significant effect of scheme on European site(s) alone?	Effect in combination with other options, plans and projects?	Is scheme likely to have a significant effect on European site(s)?
			negligible, and will be for a temporary period. No operational impacts have been identified. The SAC is a sufficient distance from the impacted reach that there would be no hydrodynamic connectivity between channel and the common, particularly during dry conditions.			
Ouse Raw Water Transfer	SAC (7.25km)	North Atlantic wet heaths with <i>Erica</i> tetralix European dry heaths	The option requires the construction of a new river intake. The nearest designated site is 7.25km away and if best practice for the construction is followed, there should be no adverse impacts on noise or visual amenity. The construction will require minimal numbers of HGV lorries to transport the material. Transport will utilise the existing road network, however, the increase in vehicle numbers required for the construction of the scheme is considered to be negligible, and will be for a temporary period.	None	None	No
			No operational impacts have been identified. The SAC is a sufficient distance from the impacted reach that there would be no hydrodynamic connectivity between channel and the common, particularly during dry conditions.			
Increased Ouse pumping capacity	SAC (7.1km)	North Atlantic wet heaths with <i>Erica</i> tetralix European dry heaths	The option requires the construction of a new pipeline and pumps. The nearest designated site is 7.1km away and if best practice for the construction is followed, there should be no	None	None	No

Option(s)	European Site within zone of minor, moderate or major hydrological impact ¹⁶	Qualifying features (European sites)	features/main habitats?	Potential likely significant effect of scheme on European site(s) alone?	Effect in combination with other options, plans and projects?	Is scheme likely to have a significant effect on European site(s)?
			adverse impacts on noise or visual amenity. The construction will require minimal numbers of HGV lorries to transport the material. Transport will utilise the existing road network, however, the increase in vehicle numbers required for the construction of the scheme is considered to be negligible, and will be for a temporary period. The SAC is a sufficient distance from the impacted reach that there would be no hydrodynamic connectivity between channel and			
			the common, particularly during dry conditions and the operation.			
Tees – Derwent Pipeline	North Pennine Dales Meadows SAC (>7km)	Mountain hay meadows Molinia meadows on calcareous, peaty of clayey-silt-laden soils (Molinion caeruleae)	Construction associated with this option includes a new pipeline and inline pumping station which will connect the existing Blackwell to Birkby pipeline to a high point and a new break pressure tank at the Yorkshire Water site at Bullamoor. The construction will require number of HGV lorries to transport the material. Transport will utilise the existing road network, however, the increase in vehicle numbers required for the construction of the scheme is considered to be negligible, and will be for a temporary period. Noise and dust is likely to be minimal if best practice methods are followed. Further, the proposed pipeline and infrastructure	None	None	No

Option(s)	European Site within zone of minor, moderate or major hydrological impact ¹⁶	Qualifying features (European sites)		Potential likely significant effect of scheme on European site(s) alone?	Effect in combination with other options, plans and projects?	Is scheme likely to have a significant effect on European site(s)?
			required for the scheme are sufficiently distanced from this European site for direct and in-direct impacts to be unlikely to affect qualifying features during construction and operation.			
			A single component of the European site, Thorneyburn Meadow, an alluvial floodplain, is located adjacent to the River Tyne approximately 7km downstream of Kielder Water. Although the impacts of additional releases from Kielder Reservoir during dry weather flows have the potential to alter water levels in the Tyne, it is unlikely that they will be of significant magnitude to have a significant effect on the qualifying features.			
			Elsewhere, operation of the proposed scheme will not affect this European site as the hydrological connectivity falls outside of the area of influence of the scheme.			
	Border Mires, Kielder-Butterburn SAC (3.2km)	Blanket bogs Transition mires and quaking bogs Northern Atlantic wet heaths with <i>Erica</i> tetralix European dry heaths Petrifying springs with tufa formation (Cratoneurion)	The construction associated with this option is not nearby to the designated site, therefore no construction impacts are anticipated. The operational impact of additional drawdown of the reservoir to support the scheme and higher releases in dry weather is unlikely to impact on the bogs and mire habitat as the reservoir and flow releases do not contribute to the hydrological balance of these habitats.	None	None	No

w n n	European Site vithin zone of ninor, moderate or najor hydrological mpact ¹⁶		features/main habitats?	Potential likely significant effect of scheme on European site(s) alone?	Effect in combination with other options, plans and projects?	Is scheme likely to have a significant effect on European site(s)?
F '		Northern Atlantic wet heaths with Erica tetralix European dry heaths Juniperus communis formations on heaths or calcareous grasslands Calaminarian grasslands of the Violetalia calaminariae Siliceous alpine and boreal grasslands Semi-natural dry grasslands and scrubland facies: on calcareous substrates (Festuco-Brometalia) Blanket bogs Petrifying springs with tufa formation (Cratoneurion) Alkaline fens Siliceous scree of the montane to snow levels (Androsacetalia alpinae and Galeopsietalia ladani) Calcareous rocky slopes with chasmophytic vegetation Siliceous rocky slopes with chasmophytic vegetation Old sessile oak woods with Ilex and Blechnum in the British Isles Saxifraga hirculus Marsh saxifrage Saxifraga hirculus	Construction associated with this option is not near this designated site. These designated sites incorporate Cow Green Reservoir and the Upper Tees. These sites are designated for moorland and upland habitats which would not be impacted by water level changes in the River Tees as a result of the transfer and operational use. At Cow Green Reservoir, all releases and associated water level drawdown would be within the bounds of the current abstraction licences. The licensed abstractions and associated reservoir releases and changes in water levels have been considered by the Habitats Directive Review of Consents process, which concluded there would be no adverse effect on the integrity of these European sites.	None	None	No

Option(s)	European Site within zone of minor, moderate or major hydrological impact ¹⁶	Qualifying features (European sites)	Potential for effects on qualifying features/main habitats?	Potential likely significant effect of scheme on European site(s) alone?	Effect in combination with other options, plans and projects?	Is scheme likely to have a significant effect on European site(s)?
	Moor House - Upper Teesdale SAC (<1km)	Hard oligo-mesotrophic waters with benthic vegetation of <i>Chara</i> spp. Alpine and Boreal heaths <i>Juniperus communis</i> formations on heaths or calcareous grassland Calaminarian grasslands of the <i>Violetalia calaminariae</i> Siliceous alpine and boreal grasslands Semi-natural dry grasslands and scrubland facies: on calcareous substrates (<i>Festuco-Brometalia</i>) Molinia meadows on calcareous, peaty or clayey-silt-laden soils (<i>Molinion caeruleae</i>) Hydrophilous tall herb fringe	Construction associated with this option is not near this designated site. These designated sites incorporate Cow Green Reservoir and the Upper Tees. These sites are designated for moorland and upland habitats which would not be impacted by water level changes in the River Tees as a result of the transfer and operational use. At Cow Green Reservoir, all releases and associated water level drawdown would be within the bounds of the current abstraction licences. The licensed abstractions and associated reservoir releases and changes in water levels have been considered by the Habitats Directive Review of Consents process, which concluded there would be no adverse effect on the integrity of these European sites.	None	None	No
		communities of plains and of the montane to alpine levels Mountain hay meadows Blanket bogs Petrifying springs with tufa formation (Cratoneurion)				

Option(s)	European Site within zone of minor, moderate or major hydrological impact ¹⁶	Qualifying features (European sites)		Potential likely significant effect of scheme on European site(s) alone?	Effect in combination with other options, plans and projects?	Is scheme likely to have a significant effect on European site(s)?
		Alkaline fens				
		Alpine pioneer formations of the Caricion bicoloris-atrofuscae				
		Siliceous scree of the montane to snow levels (Androsacetalia alpinae and Galeopsietalia ladani)				
		Calcareous and calcshist screes of the montane to alpine levels (<i>Thlaspietea rotundifolii</i>)				
		Calcareous rocky slopes with chasmophytic vegetation				
		Siliceous rocky slopes with chasmophytic vegetation				
		Round-mouthed whorl snail Vertigo genesii				
		Marsh saxifrage Saxifraga hirculus				
		European dry heaths				
		Limestone pavements				
	North York Moors	Northern Atlantic wet heaths with <i>Erica</i>	Construction associated with this option is not	None	None	No
	SPA & SAC (13km)	tetralix	near this designated site.			
		European dry heaths	Operation of the proposed scheme will not affect			
		Blanket bogs Falcon Falco columbarius golden plover Pluvialis apricaria	the European site as the hydrological connectivity falls outside of the area of influence of the scheme. In addition, the proposed pipeline			

Option(s)	European Site within zone of minor, moderate or major hydrological impact ¹⁶	Qualifying features (European sites)	Potential for effects on qualifying features/main habitats?	Potential likely significant effect of scheme on European site(s) alone?	Effect in combination with other options, plans and projects?	Is scheme likely to have a significant effect on European site(s)?
			and infrastructure required for the scheme are sufficiently distanced from the European site for direct and in-direct impacts to be unlikely to affect qualifying features.			
	Irthinghead Mires Ramsar (7.48km)	The site supports an outstanding example of undamaged blanket bog characteristic of the vegetation of upland north-western Britain. The site also supports a notable variety of Sphagnum moss, several rare plants and the rare spider Eboria caliginosa.	No construction associated with this option is near the designated site. The operation of option and the compensation release in dry weather conditions from Kielder Water is unlikely to influence the hydrology of this European site. In addition, the proposed infrastructure required for this scheme is sufficiently distanced (>10km) from this European site for direct and in-direct impacts to be negligible.	None	None	No
North West reservoir abstraction	SAC (2.20km)	Northern Atlantic wet heaths with <i>Erica tetralix</i> European dry heaths Blanket bogs Transition mires and quaking bogs Old sessile oak woods with <i>Ilex</i> and <i>Blechnum</i> in the British Isles	A temporary pump would be needed to transfer the water from North West Reservoir to Bradford WTW 1. The construction will require a number of HGV lorries to transport the material. Transport will utilise the existing road network, however, the increase in vehicle numbers required for the construction of the scheme is considered to be negligible, and will be for a	None	None	No
	Peak District Moors (South Pennine Moors Phase 2) SPA (2.20km)	Short eared owl <i>Asio flammeus</i> Merlin <i>Falco columbarius</i> Golden plover <i>Pluvialis apricaria</i> Merlin <i>Falco columbarius</i> Peregrine <i>Falco peregrinus</i>	temporary period. Noise and dust is likely to be minimal if best practice methods are followed. As the pipe is temporary there will be no long-lasting impacts on the designation.	None	None	No
		Dunlin <i>Calidris alpina schinzii</i>	The Moors are upstream of the impacted reach.			

Option(s)	European Site	Qualifying features (European sites)	Potential for effects on qualifying	Potential	Effect in	Is scheme
	within zone of		features/main habitats?	likely	combination	likely to have
	minor, moderate or			significant	with other	a significant
	major hydrological			effect of	options, plans	effect on
	impact ¹⁶			scheme on	and projects?	European
				European		site(s)?
				site(s)		
				alone?		
			The gradients between the moor and the valley			
			are sufficiently steep that there would be no			
			hydrodynamic connectivity between channel and			
			the moor, particularly during dry conditions. The			
			drought option allows the continued release of			
			compensational flows and operational impacts			
			are considered negligible.			

Information to Inform the Appropriate Assessment

HRA Guidance indicates that the Plan making authority (in this case Yorkshire Water) shall adopt, or otherwise give effect to the Plan, only after having ascertained that it will not adversely affect the integrity of a European site. Stage 1 HRA screening of the Final Drought Plan 2019 has indicated that likely significant effects on the North Pennine Dales Meadows SAC or the South Pennine Moors SPA could not be ruled out as a result of the implementation of the North Yorkshire Groundwater increased abstraction and Aire abstraction drought options respectively. As such, a Stage 2 HRA was required to determine whether the implementation of the these drought options could impact on the conservation objectives and subsequently site integrity of these European sites.

The Information to Inform the Appropriate Assessment is provided in full as **Annex A**.

In summary, the units of the North Pennine Dales Meadows SAC most likely to be affected by the scheme are located between 4.9km and 6.7km from the North Yorkshire Groundwater increased abstraction location. Analysis of geological and borehole data indicate that the SACs are above the groundwater water table level and that the SACs are designated for non-water dependant features. As such, it is concluded that abstraction from the proposed North Yorkshire Groundwater increased abstraction Scheme will not have a significant adverse effect on the qualifying features of the North Pennine Dales Meadows SAC.

The construction activities associated with the Aire abstraction Scheme could potentially result in noise impacts. To ensure that there are no adverse effects on this particular conservation objective, the target for all the qualifying features is to restrict the frequency, duration and/or intensity of disturbance affecting nesting, roosting, foraging, feeding, moulting and/or loafing birds so that the SPA assemblage feature is not significantly disturbed. However, with the incorporation of selected mitigation measures, it is considered that the impacts associated with the construction activities will not result in adverse effects the integrity of the site.

Potential In-Combination Effects of Drought Options

Individually, YWSL drought options were identified as having no likely significant effects on European sites (see **Table 6.5**). However, a number of drought options could be used at a similar time, should they be required, and therefore an assessment has been completed to determine the potential for LSEs, as detailed in **Table 6.6**, column 6. In addition, **Table 6.6** shows the cumulative effects assessment for the Humber Estuary EMS.

In summary, no cumulative or in-combination impacts of operating the drought options at the same time, or with other relevant plans and projects, on European Sites have been identified.

Table 6.6 – Cumulative Effects Assessment on the Humber Estuary

Option	European Site or SSSI within zone of minor, moderate or major hydrological impact	Qualifying features (European sites) and main habitats (SSSI)	Potential for cumulative effects on qualifying features/main habitats?	Potential cumulative effect?	Are the cumulative effects of schemes likely to have a significant effect on European sites?
All Options	Humber Estuary SAC/SPA/ RAMSAR	As above	Any reduction in freshwater flows could potentially affect qualifying interests for which Humber Estuary is designated, specifically river and sea lamprey (entrainment, attractant flows, dissolved oxygen etc).	Yes	No
			Extensive work undertaken by YWSL and signed off by Natural England and the Environment Agency for those options to be implemented in the first two years of a drought has shown that cumulative impacts of all drought options would be unlikely to have any adverse effect on the integrity of the European site.		
			Assessment of the cumulative impact of options in a third year of drought has been carried out. Not all of the options for a third year of drought would be implemented - at most, only 2 options are likely to be implemented. The two options involving abstraction from the River Tees would have no cumulative effect on flows to the Humber Estuary EMS. Assessment indicates that the additional abstraction from any combination of the remaining long-term drought options is unlikely to lead to any significant effect on the Humber Estuary EMS.		
			If all of the River Ouse options were to be implemented (and assuming the Ouse increased abstraction drought permit is already in place),		

Option	European Site or SSSI within zone of minor, moderate or major hydrological impact	Qualifying features (European sites) and main habitats (SSSI)	Potential for cumulative effects on qualifying features/main habitats?	cumulative effect?	Are the cumulative effects of schemes likely to have a significant effect on European sites?
			cumulative impacts downstream of Naburn sewage treatment works to the tidal limit at Q99 and Q95 flows would be moderate and minor adverse respectively. Mass balance water quality calculations suggest that this would not result in significant effects on water quality in the Humber Estuary, but this should be reviewed in more detail in the event that a decision was made to implement all of the River Ouse options in a 3rd consecutive year of drought. This would need to take into account the prevailing water quality conditions during that specific drought event which will vary according to time of year temperature and underlying water quality conditions in the lower Ouse and Humber Estuary.		

Conclusions of HRA Screening: Final Drought Plan 2019

HRA Screening and Requirement for Appropriate Assessment

Stage 1 HRA screening of the Final Drought Plan 2019 has indicated that likely significant effects on the North Pennine Dales Meadows SAC could not be ruled out as a result of the implementation of the North Yorkshire Groundwater increased abstraction drought option. Similarly, the Stage 1 HRA screening also concluded that that likely significant effects on the South Pennine Moors (Phase 2) SPA could not be ruled out as a result of the construction activities associated with the new pipeline for the River Aire abstraction long-term drought option. An Appropriate Assessment has been undertaken for both options and are provided as **Annex A**. The Appropriate Assessment concludes that abstraction from the proposed North Yorkshire Groundwater increased abstraction drought option will not have an adverse effect on the qualifying features of the North Pennine Dales Meadows SAC. The Appropriate Assessment also concludes that, with the incorporation of suitable mitigation measures, the construction activities associated with the River Aire abstraction drought option will not have adverse effect on the qualifying features of the South Pennine Moors (Phase 2) SPA.

The HRA screening concludes there are no likely significant effects on the Humber Estuary European Marine site (EMS) or other European Designated Sites within the drought option areas. **Table 6.5** shows the assessment for each drought option and **Table 6.6** shows the cumulative effects assessment for the Humber Estuary EMS. Accordingly, it is concluded that there are no other requirements for Appropriate Assessment.

The HRA has included Long Term Options (LTO) in the event of a third year of a drought, although the specific timing of the LTO is unknown. None of these options would lead to likely significant effects on a European site.

Should all of the River Ouse options be implemented in a third year of drought, the cumulative impact would be a moderate impact on river flows in the reach between the River Ouse and Naburn sewage treatment works (STW) discharge and a minor impact on river flows downstream due to the flow contribution from the STW. The cumulative impact on water quality downstream of Naburn to the tidal limit due to reduced dilution is a minor change (7%) in ammonia concentrations and BOD at Q95 flows. The impacts of these changes in water quality are not considered to have a likely significant effect on water quality in the Humber Estuary EMS. It is important to distinguish between the impact of drought on the Humber Estuary and the additional impact due to implementation of the drought management options. The reduction in river flow due to the drought management options is ameliorated by the dry weather flow from Naburn sewage works discharge, such that the reduction in the River Ouse discharge to the Humber Estuary is not considered to have a likely significant effect on water quality in the Humber Estuary.

In-combination Impacts

Between Yorkshire Water Drought Options

As identified above, cumulative impacts have been assessed between drought options and the conclusion reached that no likely significant effects on European sites would occur (see **Tables 6.4-6.6**).

It would be important to review the potential for cumulative effects on the Humber Estuary EMS as a drought develops, taking into consideration the prevailing water quality conditions, time of year, water temperatures and the prevailing quality of the key effluent discharges to the river systems draining to the Humber. This information would be available from the indrought baseline monitoring set out in the Environmental Monitoring Plan.

With neighbouring water companies

Assessment of cumulative impacts on the Humber Estuary EMS arising from drought plan options of neighbouring water companies that may affect river catchments draining to the Humber Estuary has also been carried out. There are no drought plan options in the Anglian Water Drought Plan 2019 that impact on the Humber Estuary. There are a small number of options in the River Trent basin in the Severn Trent Water Drought Plan 2019, but these are located a considerable distance upstream in the Derbyshire Derwent catchment and are assessed as having only a negligible impact on flows to the Humber Estuary.

Consequently, the cumulative impact of other water company drought plan options acting in combination with the Yorkshire Water Drought Plan is assessed as not having likely significant effects on the Humber Estuary EMS.

Annex A: Information to Inform the Appropriate Assessment

Introduction

Requirement for Habitats Regulations Assessment

This Annex presents the information required to inform the Appropriate Assessment of the North Yorkshire Groundwater increased abstraction and the Aire abstraction long-term drought options, which must be undertaken by the competent authorities, in this case Yorkshire Water. This Annex represents Stage 2 of the Habitats Regulations Assessment (HRA) process.

The Stage 2 assessment is required as screening has indicated that likely significant effects on the North Pennine Dales Meadows Special Area of Conservation (SAC) could not be ruled out as a result of the implementation of the North Yorkshire Groundwater increased abstraction drought option. In addition, the proposed pipeline associated with the Aire abstraction drought option will pass approximately 500m from the South Pennine Moors (Phase 2) Protected Areas (SPA). Potential impacts could arise during the construction phase as a result of noise generation.

It should be noted that screening identified that the implementation of either the North Yorkshire Groundwater increased abstraction or Aire abstraction drought options is not likely to result in effects when considered in-combination with any other plans or projects.

HRA Guidance for the appraisal of Plans²⁹, summarises the Habitats Regulations. Regulation 63(5) states that the Plan making authority (in this case Yorkshire Water) shall adopt, or otherwise give effect to the Plan, only after having ascertained that it will not adversely affect the integrity of a European site, subject to Regulation 64 or 105 of the Habitats Regulations.

Regulation 64 of the Habitats Regulations states:

- If the competent authority is satisfied that, there being no alternative solutions, the plan or project must be carried out for imperative reasons of overriding public interest (which, subject to paragraph (2), may be of a social or economic nature), it may agree to the plan or project notwithstanding a negative assessment of the implications for the European site or the European offshore marine site (as the case may be).
- (2) Where the site concerned hosts a priority natural habitat type or a priority species, the reasons referred to in paragraph (1) must be either—

(a)reasons relating to human health, public safety or beneficial consequences of primary importance to the environment; or

(b)any other reasons which the competent authority, having due regard to the opinion of the European Commission, considers to be imperative reasons of overriding public interest.

Regulation 105 of the Habitats Regulations states:

Where a land use plan –

²⁹ Tyldesley, D. & Chapman, C. (2015) The Habitats Regulations Assessment Handbook. DTA Publications. Version 4.

- (a)is likely to have a significant effect on a European site or a European offshore marine site (either alone or in combination with other plans or projects), and
- (b)is not directly connected with or necessary to the management of the site, the plan-making authority for that plan must, before the plan is given effect, make an appropriate assessment of the implications for the site in view of that site's conservation objectives.
- (2) The plan-making authority must for the purposes of the assessment consult the appropriate nature conservation body and have regard to any representations made by that body within such reasonable time as the authority specifies.
- (3) The plan-making authority must also, if it considers it appropriate, take the opinion of the general public, and if it does so, it must take such steps for that purpose as it considers appropriate.
- (4) In the light of the conclusions of the assessment, and subject to regulation 107, the plan-making authority must give effect to the land use plan only after having ascertained that it will not adversely affect the integrity of the European site or the European offshore marine site (as the case may be).
- (5) A plan-making authority must provide such information as the appropriate authority may reasonably require for the purposes of the discharge by the appropriate authority of its obligations under this Chapter.
- (6) This regulation does not apply in relation to a site which is
 - o (a)a European site by reason of regulation 8(1)(c), or
 - (b)a European offshore marine site by reason of regulation 18(c) of the Offshore Marine Conservation Regulations (site protected in accordance with Article 5(4) of the Habitats Directive).

Article 6 of the Habitats Directive (Council Directive 92/43/EEC on the conservation of natural habitats and of wild flora and fauna) states:

- 6(3). Any plan or project not directly connected with or necessary to the management of the site but likely to have a significant effect thereon, either individually or in combination with other plans or projects, shall be subject to appropriate assessment of its implications for the site in view of the site's conservation objectives. In the light of the conclusions of the assessment of the implications for the site and subject to the provisions of paragraph 4, the competent national authorities shall agree to the plan or project only after having ascertained that it will not adversely affect the integrity of the site concerned and, if appropriate, after having obtained the opinion of the general public.
- 6(4). If, in spite of a negative assessment of the implications for the site and in the absence of alternative solutions, a plan or project must nevertheless be carried out for imperative reasons of overriding public interest, including those of a social or economic nature, the Member State shall take all compensatory measures necessary to ensure that the overall coherence of Natura 2000 is protected. It shall inform the Commission of the compensatory measures adopted.

The Integrity test

The integrity test is the conclusion of the Stage 2 HRA (Appropriate Assessment) and requires the competent authority to ascertain whether the Plan (either alone or incombination with other plans or projects), will not have a significant adverse effect on site integrity. The following definition of site integrity is provided by Defra; the integrity of the site is:

"the coherence of its ecological structure and function, across its whole area, that enables it to sustain the habitat, complex of habitats and/or the level of populations of the species for which it was classified"³⁰.

From the evidence and assessments undertaken, a statement has been made as to whether it can be ascertained that the North Yorkshire Groundwater increased abstraction drought option alone, or in-combination with other plans or projects, will not adversely affect the integrity of a European site.

Aims and content of this Annex

Discussions were held during the assessment of Yorkshire Water's revised draft Water Resources Management Plan 2019 (WRMP19) regarding assessment of the North Yorkshire Groundwater increased abstraction, which represents the same action as the North Yorkshire Groundwater increased abstraction drought action. Yorkshire Water, Ricardo Energy & Environment and Natural England discussed and agreed the approach to, and initial findings of this assessment on 26 July 2018.

Subsequent to the publishing of Yorkshire Water's Drought Plan in 2017, there was an important judgment in the Court of Justice of the European Union (CJEU) in April 2018 which ruled that Article 6(3) of the Habitats Directive must be interpreted as meaning that mitigation measures should be assessed within the framework of an Appropriate Assessment and that it is not permissible to take account of mitigation measures at the screening stage. As a result, the potential for adverse effects associated with the construction activities of elements of the Aire abstraction requires further consideration.

This assessment considers the potentially damaging aspects of the North Yorkshire Groundwater increased abstraction and Aire abstraction drought options and the potential effects on the European sites' qualifying features and achievement of the conservation objectives.

The potential for adverse effect on the integrity of the site depends on the scale and magnitude of the proposed activity and its predicted impacts, taking into account the distribution of the designated features across the site in relation to the predicted impact and the location, timing and duration of the proposed activity and the level of understanding of the effect, such as whether it has been recorded before and, based on current ecological knowledge, whether it can be expected to operate at the site in question. Where qualitative and/or quantitative information is available, this has been used to inform the assessment. Where this information is not available, professional judgement has been used.

This report aims to set out, in sufficient detail for it to be transparent and understandable, what the effects of the North Yorkshire Groundwater increased abstraction and Aire abstraction drought options are likely to be on the internationally-designated site's qualifying feature, referring to relevant background documents and other information on which these judgements, which are essentially ecological judgements, rely. Guidance states that the size or complexity of the HRA Stage 2 report to inform the Appropriate Assessment will not necessarily reflect the scale of the project or plan, but rather the complexity of potential effects. The length of the report may not reflect the complexity of ecological judgements

-

³⁰ Defra Circular 01/2005

made to arrive at the necessary conclusions. Very complex ecological analysis and judgements may be expressed succinctly, with detailed supporting analyses contained in appendices or clearly referenced separate documents.

The main concern regarding the North Yorkshire Groundwater increased abstraction drought option relates to the increased abstraction and the potential increase in groundwater drawdown which could impact on the structure and function of water dependant habitat such as *Molinia* meadows on calcareous, peaty or clayey-silt-laden soils (*Molinion caeruleae*) (purple moor-grass meadows), a qualifying feature of the North Pennine Dales Meadows SAC.

The River Aire abstraction option involves the construction and use of a new river abstraction on the River Aire during a long-term drought. A new pipeline would be required to transfer water to the existing Bradford WTW 1, but existing distribution infrastructure could be used for transferring water from Bradford WTW 1 to the Bradford WTW 2. The construction of the new pipeline and works at the Bradford WTW 1 would occur within 500m of the South Pennine Moors SPA and noise emanating from the construction activities could have an adverse impact on the designated features of the European sites. The following sections describe the European sites and their associated conservation objectives, the location of the SAC and the SPA in relation to the North Yorkshire Groundwater increased abstraction and Aire abstraction options, the potential impacts on the European sites and the findings of the integrity test.

Potential impacts of the North Yorkshire Groundwater increased abstraction Drought Option

North Pennine Dales Meadows SAC

The potential major threat to the North Pennine Dales Meadows SAC is from the change in hydrology due to the drought option and the potential impacts on designated features resulting from this. The site contains a series of isolated fields within several north Pennine and Cumbrian valleys and encompasses the range of variation exhibited by mountain hay meadows in the UK. The grasslands included within the site exhibit very limited effects of agricultural improvement and show good conservation of structure and function. A wide range of rare and local meadow species are contained within the meadows, including globeflower *Trollius europaeus*, the lady's-mantles *Alchemilla acutiloba*, *A. monticola* and *A. subcrenata*, and spignel *Meum athamanticum*.

The site is designated under article 4(4) of the Directive (92/43/EEC) as it hosts the following habitats listed in Annex I:

- Molinia meadows on calcareous, peaty or clayey-silt-laden soils (Molinion caeruleae).
 (purple moor-grass meadows).
- Mountain hay meadows.

Of particular concern with regards to the proposed scheme is the potential hydrological impact of the scheme on the *Molinia* meadows. These meadows are found mainly on moist, moderately base-rich, peats and peaty gley soils, often with fluctuating water tables. This habitat type includes the most species-rich *Molinia* grasslands in the UK, in which purple moor-grass *Molinia caerulea* is accompanied by a wide range of associated species, including rushes, sedges and tall-growing herbs.

The North Yorkshire Groundwater increased abstraction drought option aims to increase average abstraction by 2MI/d (from 8MI/d to 10MI/d) and peak abstraction from 12.5 to 14.5MI/d. Although the major threats to the SAC are related to soil compaction and land use management, there remains uncertainty with regards to the extent of drawdown associated with the increased abstraction and the subsequent impact on groundwater.

Conservation Objectives

The conservation objectives for North Pennine Dales Meadows SAC aims to ensure that the integrity of the site is maintained or restored as appropriate, and ensure that the site contributes to achieving the Favourable Conservation Status of its Qualifying Features, by maintaining or restoring:

- The extent and distribution of qualifying natural habitats
- The structure and function (including typical species) of qualifying natural habitats, and
- The supporting processes on which qualifying natural habitats and the habitats of qualifying species rely.

Location of SAC in relation to the North Yorkshire Groundwater Boreholes

Details regarding the geographical location of the SAC in relation to the North Yorkshire Groundwater Boreholes drought option is presented in Table A.1 and Figure A.1. The units of the SAC most likely to be affected by the scheme are located between 4.9km and 6.7km from the North Yorkshire Groundwater Boreholes. North Pennines Dales Meadows Unit 1 is associated with the Richmond Meadows Site of Special Scientific Interest (SSSI), while Unit 2 and Unit 3 are associated with the Gingerfields SSSI.

Table A.1: SAC geographical details

SAC name and NGR	Associated SSSI	Distance from borehole to closest point on boundary (km)	Surface elevation (lowest point) (mAOD)	Difference in surface elevation between SAC and borehole (68.4mAOD) (mAOD)
North Pennines Dales Meadows (Unit 1) (NZ1757900764)	Richmond Meadows	4.911	100.6	32.2
North Pennines Dales Meadows (Unit 2) (NZ1671102229)	Gingerfields	5.966	214	145.6
North Pennines Dales Meadows (Unit 3) (NZ1608402419)	Gingerfields	6.692	240	171.6

Richmond Meadows

Richmond Meadows are of special interest for their areas of unimproved neutral grassland of a type that is rare and threatened at the local and national levels. The nature conservation is maintained through hay meadow management without agricultural intensification. The site comprises two fields (SSSI units) which lie at altitudes of approximately 100m (eastern field) and 150m (western field) above sea level. Both lie on moderately sloping ground, the former on a north-facing slope, the latter south-facing. The grassland communities present are typical of traditionally managed hay meadows of the Northern English Uplands.

Despite the differences in altitude and aspect, the two units are very similar in character and retain a rich flora throughout with a diverse range of hay meadow species. Wood crane's bill, ribwort plantain (*Plantago lanceolata*), common sorrel (*Rumex acetosa*), sweet vernal-grass and red fescue (*Festuca rubra*) are common components of both swards. Also occurring in both fields are meadow crane's bill (*Geranium pratense*), pignut (*Conopodium majus*), meadow vetchling (*Lathyrus pratensis*), crested dog's tail (*Cynosurus cristatus*), common mouse-ear (*Cerastium fontanum*), and lady's-mantle (*Alchemilla glabra*).

Localised variations in soil moisture contribute to variety in the sward's species composition, with great burnet (*Sanguisorba officinalis*)) and meadowsweet (*Filipendula ulmaria*) being locally frequent on the damper areas. A marked ditch runs across the eastern field and this supports a range of moisture-loving species absent from the western half of the site,

including, marsh-marigold (*Caltha palustris*), yellow iris (*Iris pseudacorus*), reed canarygrass (*Phalaris arundinacea*) and floating sweet-grass (*Gylceria fluitans*).

A condition assessment of the SSSI habitat units indicated that the habitats were in an Unfavourable (recovering) and favourable condition respectively. Considering the grassland species associated with the Richmond Meadows SSSI, the meadows are most likely representative of the Annex 1 habitat - Mountain hay meadows. This habitat type is not considered to be a water dependant habitat³¹.

Gingerfields

Gingerfields comprises two meadows in close proximity which are botanically rich and depend on the continuation of traditional grazing and mowing management for the survival of their flora.

The eastern field (SSSI unit 1) is bounded by trees and shrubs including ash *Fraxinus* excelsior, hazel *Corylus avellana*, blackthorn *Prunus spinosa* and dog-rose *Rosa canina*. The sward is characterised by sweet vernal-grass *Anthoxanthum odoratum*, crested dog'stail *Cynosurus cristatus*, yellow oat-grass *Trisetum flavescens*, quaking-grass *Briza* media and false oat-grass *Arrhenatherum elatius*. Herbs are abundant and include wood crane'sbill *Geranium sylvaticum*, meadow crane's-bill *G. pratense*, oxeye daisy *Leucanthemum vulgare*, red clover *Trifolium pratense*, cowslip *Primula veris*, meadow vetchling *Lathyrus pratensis*, lady'smantle *Alchemilla* agg., betony *Stachys officinalis* and goat's-beard *Tragopogon pratensis*.

The western field (SSSI unit 2) supports two distinct grassland types. Areas of thin soils have a calcicolous (lime-loving) sward typified by sheep's-fescue *Festuca ovina*, salad burnet *Sanguisorba* minor, common rock-rose *Helianthemum nummularium*, lady's bedstraw *Galium verum* and mouseeared hawkweed *Hieracium pilosella*. The majority of the field supports a more neutral sward of crested dog's-tail, sweet vernal-grass, common bent *Agrostis capillaris* and perennial ryegrass *Lolium perenne*. Herbs include ribwort plantain *Plantago lanceolata*, cat's-ear *Hypochoeris radicata* and great burnet *Sanguisorba officinalis*. Most notably, the field supports a large population of the regionally rare species, meadow saffron *Colchicum autumnale*.

A condition assessment of the SSSI habitat units indicated that the habitats were in an unfavourable (recovering) and favourable condition respectively. Considering the grassland species associated with the Gingerfields SSSI, the meadows are most likely representative of the Annex 1 habitat - Mountain hay meadows. This habitat type is not considered to be a water depended habitat³².

³¹ UK Technical Advisory Group on the Water Framework Directive (2003). Guidance on the Identification of Natura Protected Areas [Final].

³² UK Technical Advisory Group on the Water Framework Directive (2003). Guidance on the Identification of Natura Protected Areas [Final].

Potential Impact on SAC designated features

Geology

A review of the geology associated with the study area has been undertaken. The North Yorkshire Groundwater Borehole lies on a fault between Millstone Grit Group mudstones (to the south, Namurian stage: 326-315Ma (millions of years) and Richmond Chert (to the north, Pendelian stage: ~326Ma).

The geology of the North Pennine Dales Meadows SAC is described as follows:

- Unit 1: lies mostly on Richmond Chert. A small section of the SAC lies on Great Limestone Member (Pendelian, ~326Ma). (The Great Limestone Member is also known as the Main Limestone on British Geological Survey (BGS) 50k geological maps).
- Unit 2: Lies nearly wholly upon the Great Limestone Member. A small section of the site margin lies on Richmond Chert.
- Unit 3: Lies mostly upon the Alston Formation (sandstone) (Asbian stage to Pendelian stage, ~337.5-326Ma). Southern and western margins lie on the Great Limestone Member.

Faulting can commonly control groundwater movement. The borehole lies on an SW-NE trending fault, with no faults linking with SACs. Unit 3 lies on a fault but is not connected to others in the area (according to BGS mapping). It is therefore highly likely that there is no fault connectivity between the three sites and the borehole and it is assumed that there is no connectivity in groundwater between the sites and the borehole.

Hydrogeology

A review of *Magic.gov.uk* shows no presence of springs at any of the three sites on its 1:10000 OS mapping layer.

BGS hydrogeology classification data (625k scale) indicates that the lithologies forming the rockhead around the borehole and outwards to the north and west (encompassing the three SAC sites) are the Yordale Group aquifers which are classed as multi-layered, moderately productive aquifers where flow is virtually all through fractures and discontinuities. The BGS data indicates that in these rocks, yields of less than 5l/s are common with most water being derived from limestones and sandstones. On the south side of the fault, where the borehole is situated, the BGS data indicates the rocks are of the Millstone Grit Group aquifer, also a regionally significant, multi-layered, moderately productive aquifer where virtually all flow is through fractures and other discontinuities.

At the North Yorkshire Groundwater boreholes, BGS aquifer properties data state that the borehole abstracts from the Stainmore Formation, which suggests that the source aquifer is likely the Great Limestone Member.

Consideration of Environment Agency Source Protection Zones shows that there is a Zone 1 plotted around the borehole. This is funnel shaped with the wide end of the funnel pointing due west. The largest distance between the boundary of Zone 1 and the borehole itself is not more than 890m. At its nearest, the River Swale is located approximately 64m south of the North Yorkshire Groundwater boreholes, outside of the Source Protection Zone.

There are two BGS boreholes drilled by George Stow for Yorkshire Water around the abstraction site:

- SE29NW91 (93.5m depth):
 http://scans.bgs.ac.uk/sobi_scans/boreholes/83334/images/14440971.html
- SE29NW121 (93.8m depth): http://scans.bgs.ac.uk/sobi_scans/boreholes/83304/images/10097947.html

Both boreholes were drilled between 2 September 1996 to 13 November 1996 and it appears that both of the aforementioned borehole logs are the same. Data indicates that the boreholes are lined to 46mbgl. It is assumed that these are directly related to the North Yorkshire Groundwater borehole. In the logs, the borehole is stated to be artesian and is lined to maintain this. The pumping rate was recorded as 144.7l/s with a pumped water level of 11.99mbgl. The log notes "Two sets of casings were grouted in to ensure the artesian pressure could be contained at which ever depth it was encountered. Having hit a fissure at 81m the hole made water during drilling." The lithology at 81mbgl is noted as "Hard yellow/grey limestone" of 6.5m in thickness.

The A8802 Resource Study report³³ indicates that the principal source rock for the borehole is the Great Limestone Member (which underlies the Richmond Chert). In addition to this, the report also indicates that water is supplied to the borehole from the underlying Yordale Cycle rocks of the Wensleydale Group. The aquifers are complex multi-layered aquifers comprising sequences of limestone, mudstone and sandstones. Correlation of the aforementioned borehole logs and BGS cross-section and stratigraphic log on BGS 1:50000 map sheet 41 indicates that the Four Fathom Limestone is located around 81mbgl and this is likely to be the other key groundwater source rock supplying the North Yorkshire Groundwater borehole. The presence of artesian conditions indicates a confined aquifer, and data indicates artesian flow from a head of up to 6m above ground level³⁴.

The combination of geological data and the study report therefore indicate that the Great Limestone Member and Four Fathom Limestone are the main sources of water to the borehole, with the former lithology being the principal source.

The Great Limestone Member outcrops around 3km north west of the site and it is possible that this is in hydraulic continuity with the Richmond Chert and the rocks of the underlying Wensleydale Group. Several potential areas of recharge of the aquifer have been identified, specifically from rainfall falling on the Great Limestone Member where it outcrops to the north and north west or Richmond, indirect recharge through superficial deposits and upward leakage from the underlying Carboniferous limestones particularly along faults and fractures³⁵. Analysis of structural geology of the area indicates that these rocks lie on the southern limb of an anticlinal axis, the Middleton Tyas Anticline. As strata dip gently (~6-9°) in a southeasterly direction, groundwater flows are highly likely to follow the stratal dip. Therefore, the recharge areas are likely to lie to the north and northwest of Richmond.

Since all three units of the SAC lie to some degree on the Great Limestone Member or on a lithology likely to be in hydrological connectivity to it, and hence lie within recharge areas for

35 Ibid.

³³ Arup (2006). A8802 Resource Study. Factual Report. September 2006. 123pp.

³⁴ Ibid.

the borehole, there are questions regarding the potential for impacts on groundwater at these sites.

However, the pressure head in the borehole leads to a piezometric surface for the confined water table to be around 6m above the ground level at the borehole (artesian) when the borehole is not being pumped³⁶. The surface elevation at the borehole is around 68mAOD which places the confined water level at around an elevation of 75mAOD. Any drawdown during pumping will lower this piezometric surface. Even though the three SAC units lie on the primary source lithology for the water in the borehole, they all lie at elevations significantly higher than 75mAOD (Table A.) (the lowest being Unit 1 which is ~35m higher than this level). This indicates that although they lie in the recharge zone, they are all well above the confined groundwater water table even when the borehole is not being pumped.

Summary of impacts

The Resource Study report and analysis of borehole log for the borehole indicate that the Great Limestone Member is the principal aquifer at the borehole, with another source contributing, likely the Four Fathom Limestone. The aquifer itself is confined. These aquifers are multi-layered consisting of limestone beds with interbedded mudstones, siltstones and sandstones. BGS data indicates that the aquifer is likely to be moderately productive aquifer with flow being virtually all through fractures and discontinuities.

Analysis of BGS geological data, particularly faults, indicates that the boreholes lie on a fault. Importantly this fault system does not appear to be connected, or pass close to, any of the three SAC Units. Unit 1, lies on Richmond Chert, Unit 2 lies mostly on the Great Limestone member while Unit 3 lies mostly on the Alston Formation. There are no springs identified on high resolution OS mapping at any of these sites. The lithologies on which these SACs are found are either the principal source for the borehole or likely hydrologically connected to it (Great Limestone Member) and as such the SACs lie within the rainwater recharge area of the borehole.

Although the Four Fathom Limestone has been identified as another source, the SACs lie on rocks which are geologically younger and lie stratigraphically below the Four Fathom Limestone. This, and the presence of less permeable lithologies stacked vertically, indicates there is likely to be no impact on draw down in the Four Fathom Limestone.

The borehole is artesian, with a piezometric surface which is ~6mAOD above the ground level at the borehole. This means that the rest water level in the confined aquifer from which water is abstracted is no more than 75mAOD elevation. Compared with all three SAC sites, this is significantly lower than the elevation of these sites. Therefore, all three sites already lie above the groundwater water table and cannot be affected by drawdown.

It is also noted that the three SAC units are associated with the Richmond Meadows SSSI and Gingerfields SSSI respectively. Priority habitat data indicates that the habitats associated with these SSSIs are mountain hay meadows and this habitat is not considered to be a water dependant habitat.

99

³⁶ Arup (2006). A8802 Resource Study. Factual Report. September 2006. 123pp.

Therefore, given the evidence presented above, namely faults, the absence of springs, stratigraphic relationships, dependency of vegetation habitats on water and relationships between groundwater level and SAC site elevation, it is concluded that even though the SACs lie within the recharge area, the sites cannot be impacted by abstraction from the borehole.

Integrity Test

In conclusion, the North Yorkshire Groundwater Borehole drought option will not, alone or incombination with other plans or projects, have an impact on the conservation objectives or the qualifying features of the North Pennine Dales Meadows SAC. As such, the North Yorkshire Groundwater Borehole drought option will not have a significant adverse effect on the integrity.

Potential impacts of the River Aire Abstraction Drought Option

South Pennine Moors (Phase 2) SPA

The potential major threat to the South Pennine Moors (Phase 2) SPA relates to potential noise impacts emanating for construction activities in the vicinity of the Bradford WTW 1.

The South Pennine Moors Phase 2 SPA includes two discrete blocks of moorland, one south of Ilkley and another on the watershed between Bradford and Burnley and stretching south to Marsden at the northern edge of the Peak District. It covers extensive tracts of seminatural moorland habitats including upland heath and blanket mire. The site is of European importance for several upland breeding species of bird, including birds of prey and waders. Habitats around the moorland provide key feeding areas for some key moorland-breeding species in particular both Merlin *Falco columbarius* and Golden Plover *Pluvialis apricaria*. The northern end of the South Pennine Moors SPA is within 10 km of the North Pennine Moors SPA which supports a similar assemblage of upland breeding species

Conservation objectives

The conservation objectives for South Pennine Moors Phase 2 SPA aims to ensure that integrity of the site is maintained or restored as appropriate, and ensure that the site contributes to achieving the aims of the Wild Birds Directive, by maintaining or restoring;

- The extent and distribution of the habitats of the qualifying features,
- The structure and function of the habitats of the qualifying features.
- The supporting processes on which the habitats of the qualifying features rely,
- The population of each of the qualifying features, and,
- The distribution of the qualifying features within the site.

Location of SPA in relation to the River Aire Abstraction option

Details regarding the geographical location of the SAC in relation to the River Aire Abstraction drought option, the areas most likely to be associated with the construction activities includes Units 10 and 11 of the South Pennine Moors Site of Special Scientific Interest (SSSI), located 950m and 490m from the nearest construction point. Both units are considered to be in an unfavourable-recovering condition.

In addition to the qualifying features of the SAC, the deeper cover provided by the heather provides nest sites for a range of other bird species. Most reliant on the heather moors are the red grouse *Lagopus lagopus scoticus* a sub-species of the willow grouse restricted to the

British Isles. Their stronghold is on the managed moors of the Haworth Moors complex. Golden plover are also known to nest on recently burnt areas of heather. Curlews favour the wet acid grasslands and semi-improved areas on the edge of the moors to breed. A significant number (0.8%) of the British curlew population breed on the South Pennine Moors sharing this habitat with lapwing *Vanellus vanellus* and in the wettest areas snipe *Gallinago gallinago* and redshank *Tringa totanus*. Twite *Carduelis flavirostris* on the South Pennine Moors represent 1% of the British breeding population. These birds are an isolated southern out-post of the race pipilans that occurs only in Scandinavia and the British Isles and is itself isolated from the rest of the world population in the mountains of Central Asia. The birds on the South Pennine Moors are vital to maintain the present world distribution. Twite use virtually all the moorland habitats at different stages of their lifecycle. They prefer heather for nesting but also use bracken, boulder screes, grass tussocks and dry stone walls. Feeding on small seeds they utilise grassy areas throughout the moorlands, weedy areas on the moorland edge, semi-improved pastures and even areas of burnt Molinia grassland.

The large reservoirs within and adjacent to the site provide feeding areas for moorland nesting birds like dunlin as well as nesting habitat for common sandpiper *Actitis hypoleucos* and grey wagtail *Motacilla cinerea*.

Potential Impact on SPA designated features

Noise Impacts

Information provided in the Supplementary advice on conserving and restoring site features suggest the following³⁷:

- At the time of its classification, the SPA supported 28 breeding pairs of merlin, which represented 4.3% of the British breeding population. A majority of merlin in the UK nest in a shallow scrape on the ground, lined with small twigs, pieces of heather, bracken and other material and concealed by heather. Territories are traditional, and are used repeatedly from year to year by successive generations of birds. Eggs are laid between May and early June and the young in a ground nest will often leave the nest at 18-20 days and scatter into the surrounding undergrowth. They fledge at 25-32 days, and are independent about a month later. One brood a year is raised. Replacement clutches are laid after early egg loss.
- At the time of its classification, the SPA supported 292 breeding pairs of golden plover, which represented 1.2 % of the British breeding population. Golden plover nest in a shallow scrape on the ground often hidden by moorland vegetation, favouring a mosaic of dense and short vegetation and large open areas for breeding. Rombalds moor particularly Burley moor region in the north, Oxenhope moor, Stairs swamp and Harry side in the central block of the SPA support good breeding densities of Golden plover whilst the southern block of the SPA supports fewer breeding numbers. Food consists of invertebrates, mainly beetles and earthworms, and so marginal or low-intensity agricultural pastures, adjacent to or nearby moorland nesting habitat, are important feeding grounds in the summer. Eggs are typically laid between April-mid-May and one brood is raised per year.
- Common sandpiper predominantly use the dense vegetation in close proximity to the major reservoir complexes in the SPA; Widdop/Gorple, Warley Moor, Walshaw Dean and Warland/ White reservoir's. The central block of the SPA support the core breeding area for Dunlin, predominantly using Lord's and will's allotments and Nab hill. Twite predominantly use the southern block of the SPA, with the core breeding area being north of the M62 on the edges of Soyland and Rishworth Moor. Snipe use the eastern side of the central block predominantly Pickles rough and Warley moor. Curlew are present throughout the SPA with Oxenhope moor and Heptonstall Moor supporting high densities during the breeding season. Whinchat are scarce across the SPA and therefore difficult to determine local use across the site. Redshank can be found in the damp moorland fringe habitat near to Oxenhope Moor and Heptonstall Moor. Ring ouzel are scarce across the SPA and therefore difficult to determine local use across the site. Lapwing predominantly use the moorland fringe with shorter vegetation and Oxenhope moor supports the highest breeding pairs on the site.

Natural England's supplementary advice brings together the findings of the best available scientific evidence relating to the site's qualifying features, which may be updated or supplemented in further publications from Natural England and other sources. The local evidence used in preparing this supplementary advice has been cited. The advice presents attributes which are ecological characteristics of the designated species and habitats within a site. The listed attributes are considered to be those that best describe the site's ecological integrity and which, if safeguarded, will enable achievement of the Conservation Objectives. Each attribute has a target which is either quantified or qualitative depending on the available evidence. The target identifies as far as possible the desired state to be achieved for the attribute.

³⁷ Natural England (2018). European Site Conservation Objectives: Supplementary advice on conserving and restoring site features. South Pennine Moors (Phase 2) Special Protection Area (SPA) Site Code: UK9007022. Published 19 November 2018.



A key attribute related to the proposed construction activities, relates to the aim of restoring and enhancing supporting habitat (both within and outside the SPA) and minimising disturbance caused by human activity. To ensure that there are no adverse effects on this particular conservation objective, the target for all the qualifying features is to restrict the frequency, duration and/or intensity of disturbance affecting nesting, roosting, foraging, feeding, moulting and/or loafing birds so that the SPA assemblage feature is not significantly disturbed.

Taking into consideration the noise level generated from general building activity (c. 122dB(A))³⁸ and considering the lowest noise level identified in appropriate guidance³⁹ as likely to cause disturbance to bird species (50dB), it is concluded that noise impacts could be significant up to 1km from the boundary of the European site (precautionary). The proposed construction activities could, therefore, result in noise impacts that would disturb bird communities in the close proximity to the construction activities (including the Weecher Reservoir which is considered a Supporting habitat).

Disturbing effects can for example result in changes to feeding or roosting behaviour, increases in energy expenditure due to increased flight, abandonment of nest sites and desertion of supporting habitat (both within or outside the designated site boundary where appropriate). This may undermine successful nesting, rearing, feeding and/or roosting, and/or may reduce the availability of suitable habitat as birds are displaced and their distribution within the site contracts. Ground-nesting birds can be at particular risk from disturbance⁴⁰.

The Waterbird Disturbance Mitigation Toolkit⁴¹ Informing Estuarine Planning and Construction Projects takes this work further and looks at the sensitivity of a number of specific species to noise disturbance. This showed that effects of disturbance on wintering waterbirds (estuarine) did not tend to extend beyond 250m from the source of the noise, and also derived a generic overview table to calculate the likely disturbance effect for a noise level and the distance required from the source to the receptor allowing for a likely 'acceptable' noise dose of 70dB(A).

The potential disturbance from noise impacts can be mitigated through incorporation of the mitigation measures provided below.

Mitigation Measures

Natural England's supplementary advice indicate that significant numbers of each qualifying feature are most likely to be present at the SPA during the months of March – June. Avoiding construction activities during this period will reduce any impacts related to noise. Outside of this key period, the features are not necessarily absent, but features may be present in less significant numbers in typical years. Furthermore, in any given year, features may occur in significant numbers in months in which typically they do not. As such, additional mitigation measures should be considered during construction.

Best practicable means (BPM) as defined by the Control of Pollution Act 1974 will be implemented as part of the working methodology. This would serve to minimise the noise effects in the vicinity of the construction works. Measures that will be included in the working methodology includes:

⁴¹ Cutts N, Hemingway K and Spencer J (2013) The Waterbird Disturbance Mitigation Toolkit Informing Estuarine Planning and Construction Projects. Produced by the Institute of Estuarine and Coastal Studies (IECS). Version 3.2.



³⁸ British Standards Institute (BSI) (2009) BS5228 - Noise and Vibration Control on Construction and Open Sites. BSI, London.

³⁹ Environment Agency (2013) Bird Disturbance from Flood and Coastal Risk Management Construction Activities. Overarching Interpretive Summary Report. Prepared by Cascade Consulting and Institute of Estuarine and Coastal Studies.

⁴⁰ Natural England (2018). European Site Conservation Objectives: Supplementary advice on conserving and restoring site features. South Pennine Moors (Phase 2) Special Protection Area (SPA) Site Code: UK9007022. Published 19 November 2018.

- Where reasonably practicable, quiet working methods to be adopted, using plant with lower noise emissions,
- Locate plant away from noise and vibration sensitive receptors,
- Use acoustic screening for static items of plant and work areas where feasible,
- Use silenced and well-maintained plant conforming with the relevant EU directives relating to noise and vibration,
- Avoid breaking out hard surfaces using percussion techniques,
- Use rubber linings for chutes and dumpers etc. to reduce impact noise,
- Start-up plant and vehicles sequentially rather than all together,
- Carry out regular inspections of noise mitigation measures to ensure integrity is maintained at all times.
- Provide briefings for all site-based personnel so that noise and vibration issues are understood, and mitigation measures are adhered to,
- Manage plant movement to take account of surrounding noise sensitive receptors, as far as is reasonably practicable, and
- Carry out compliance monitoring of on-site noise levels to ensure that the agreed noise and vibration limits are being adhered to.

Integrity test

In conclusion, the North Yorkshire Groundwater drought option will not, alone or in-combination with other plans or projects, have an impact on the conservation objectives or the qualifying features of the South Pennine Moors SPA. As such, the River Aire abstraction drought option will not have a significant adverse effect on the integrity.

Conclusion

Stage 1 HRA screening has indicated that likely significant effects on the North Pennine Dales Meadows SAC could not be ruled out as a result of the implementation of the North Yorkshire Groundwater drought option. Similarly, the Stage 1 HRA screening also concluded that likely significant effects on the South Pennine Moors (Phase 2) SPA could not be ruled out as a result of the construction activities associated with the new pipeline for the North Yorkshire Groundwater long-term drought option.

HRA Guidance indicates that the Plan making authority (in this case Yorkshire Water) shall adopt, or otherwise give effect to the Plan, only after having ascertained that it will not adversely affect the integrity of a European site. As such, a Stage 2 HRA was required to determine whether the implementation of the North Yorkshire Groundwater Borehole and North Yorkshire Groundwater long-term drought options could impact on the conservation objectives or the qualifying features of the North Pennine Dales Meadows SAC and the South Pennine Moors (Phase 2) SPA respectively.

The units of the SAC most likely to be affected by the North Yorkshire Groundwater Borehole drought option are located between 4.9km and 6.7km from the North Yorkshire Groundwater Boreholes location. Analysis of geological and borehole data⁴² indicate that the SACs are above the groundwater water table level and that the SACs are designated for non-water dependant features. As such, it is concluded that abstraction from the proposed North Yorkshire Groundwater Borehole drought option will not have a significant adverse effect on the qualifying features of the North Pennine Dales Meadows SAC.

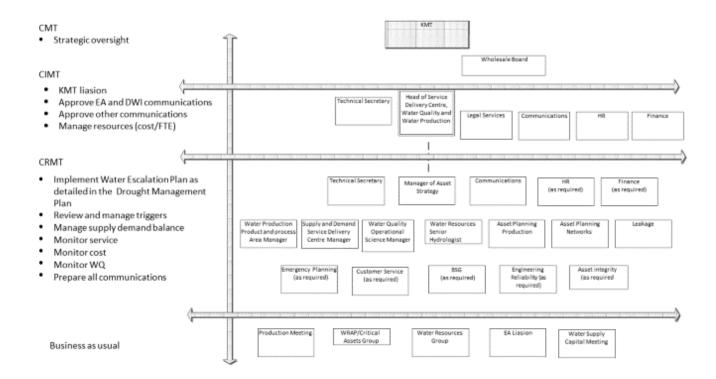
The construction activities associated with the new pipeline for the River Aire abstraction drought option will occur in close proximity to the North Area 8 Reservoir, approximately 500m from the southern boundary of the SPA. Noise impacts emanating from the construction activities could impact on the



⁴² Arup (2006). A8802 Resource Study. Factual Report. September 2006. 123pp.

qualifying feature of the SPA. However, the incorporation of suitable mitigation measures (including timing of the construction activities) will ensure that the impacts will not result in adverse effects on site integrity.

Appendix 7: Example company drought management structure



Appendix 8: Drought Communications Plan

Introduction

This document sets out our communications plans and details what messages and channels we would activate during differing drought conditions. The aim of the communications would be to update customers, stakeholders and colleagues about the situation whilst promoting the importance of making increased effort to save water in the event of a drought.

As a drought develops we'll monitor and review the effectiveness of our drought communication activities and ensure we are promoting the right messages, at the right time via the right channels.

Traffic light campaign – data and weather triggered approach

Our drought communication messages will escalate as triggers relating to demand, rainfall and reservoir levels are crossed to move from green to amber then to red status. Amber triggers are linked to customer demand reaching the 75th percentile based on historic data, rainfall below 50% of average or reservoir stocks crossing the Environment Agency early warning trigger line. If demand increases further and either reaches the 90th percentile using historic demand, rainfall has been below 50% for more than six weeks or reservoir stocks are ten weeks from crossing the DCL this triggers a greater level of messaging and media.

During the campaign the messages for each of these levels will be communicated through a number of channels. Key channels will be around owned and then paid for advertising and will use a range of social and programmatic display including video on demand (VOD), digital out of home (OOH), audio, spotify/radio etc. These can be activated on a post code level and messages can be escalated based on triggers linked to customer demand increases, low rainfall, reservoir levels and weather conditions.

Communications objectives

Our communications during a drought will aim to reduce demand for water and keep customers and stakeholders informed on the developing situation. The objectives of our communication plan are:

- Reduce domestic water use by promoting water saving messages and offering free retrofit devices.
- In consultation with retailers providing services to commercial users in the Yorkshire region, promote the need for water saving to non-household water users in our region.
- Work with the Environment Agency and other regulators to pro-actively manage communications / messages about why a drought has occurred.
- Deliver clear and consistent communications in conjunction with other water companies affected by a drought.
- Work with local stakeholders and third parties to promote drought communications in local communities.
- Communicate the activities we're undertaking to minimise the impact of the drought on customers and the environment.
- In the event of a severe drought situation, ensuring customers have access to enough water to meet their needs e.g. stand pipe locations or bottled water stations.
- Engage with customers to build their trust to know that we're dealing with the drought.

Target Audience

Our target audiences include all our customers and third parties in contact with our customers, they are grouped as:

Five million domestic households



- Vulnerable domestic customers e.g. elderly, disabled, have a serious medical condition
- Retailers and over 120,000 non-household customers
- Sensitive non-household customers e.g. hospitals and care homes
- Non-household customers using water for production
- Media (national and regional)
- Stakeholders. E.g. MPs, local authorities, Environment Agency, Ofwat, CCWater, Defra & non-government organisations (NGOs).
- Colleagues and service partners e.g. HomeServe, MMB, Kelda Group companies
- Emergency services.

To make our customer communications more effective we would use our Experian customer segments to understand how our messages need to differ in relation to the audience types. This would allow us to tailor our messages to have the best impact and enable us to target customers with appropriate messages. For example, promote garden related water efficiency in areas with gardens and not in those areas where predominately no gardens.

We would also use the customer segmentation data to identify target audiences based on geographical location, allowing us to make the message more relevant to the developing situation in that specific area, as well as identifying the most appropriate and effective communications channel to use.

Key messages

Our drought communication will aim to provide advice on how to reduce consumption and to explain what we're doing to reduce the impacts on our customers and the environment. The key messages will be based around the following;

- We're working hard to minimise the impact of the drought on our customers and the environment by managing and monitoring our water stocks.
- Everyone can make a difference and there are practical steps that can be taken to reduce use.
- We'll increase leakage reduction activity on our pipes and our customers' pipes.
- We have a unique grid system so that water can be moved around the region to where it's needed most.

Table 9.1 demonstrates the types of messages we would promote to our customers, stakeholders and colleagues at different points within a developing water resource situation.



Drought Stage	Situation	Yorkshire Water actions	Key message / action promoted to customers
Normal (green status)	 The weather conditions are normal, and water availability is fairly typical for the time of year We have a plentiful supply of water in the region provided by numerous sources i.e. reservoirs, rivers and boreholes We manage supply through our unique grid system to meet demand in Yorkshire, moving water around the region as required, to maintain a balanced supply of available resources 	 We monitor river, groundwater and reservoir levels, demand for water and changes in the weather to make sure we understand the current water situation We fix leaking pipes in our region to meet our annual leakage target We offer free water saving packs to customers and provide water efficiency information on the Yorkshire Water website and in our education centres and school lesson packs We deliver annual water saving campaign e.g. attending local events and shows 	 Even in times of plentiful supply customers should use water wisely We can all play our part in conserving water for the future Efficient use of water helps retain more water in the environment, reduces the need for investment in new supplies and can reduce individual customer water (metered customers only) and energy bills
Developing drought (amber status)	There has been prolonged dry weather and reservoir stocks lower than usual for the time of year • We continue to use our grid system to manage the amount of water we have available. Where appropriate we operate to conserve stocks in areas where resources are most affected or where there is a greater risk of environmental damage	 In addition to the above; We monitor the situation and predict the impact continued dry weather is likely to have on our water resource levels over the coming months We prepare to implement our Drought Plan if the situation worsens to minimise the impacts of droughts on customers and the 	 We have experienced lower than average rainfall and although we are not in a drought there is a risk of a drought developing if the dry period continues Customers have a part to play in using water wisely and should take additional action to conserve water where possible If customers spot leaks they should







Drought Stage	Situation	Yorkshire Water actions	Key message / action promoted to customers
	We reduce the use of river abstractions in line with licence conditions (hands off flows) to protect the environment.	 environmental We work with stakeholders (e.g. Environment Agency, CCW, other water companies) to make customers aware of the situation We increase leakage reduction activity beyond the annual target We enhance our water saving messages to customers through the use of TV and other media and increased free device giveaways 	report them to Yorkshire Water as soon as possible • Yorkshire Water is operating to secure enough water for domestic and commercial use and the environment during dry weather • Non-household customers utilising a lot of water should consider ways to reduce water use now, and consider resilience options if the drought continues.
Drought (red status)	We are experiencing a prolonged and exceptional lack of rainfall which is impacting on water supplies and the environment	 In addition to the above; We follow our Drought Plan to make the best use of the water available and minimise the impacts to people and the environment 	 Everyone must take action to help conserve water If applicable customers should follow restrictions that are put in place i.e. temporary use bans
	 Temporary Use Bans are imminent or already in place We are preparing our drought permits / order applications or they are already in place If the drought continues we'll have to make decisions about how we conserve water for essential use and may need to impose essential use drought orders 	 We work with government to ensure people have essential water We do all we can to reduce leakage from distribution pipes We work with stakeholders to ensure public health is our priority and that we minimise environmental impacts We provide regular updates through media channels on water resource 	 There is a realistic prospect that your water supply may be rationed if the situation worsens Current information on the drought and any restrictions in place can be found through the Yorkshire Water website, social media and other media communications We have plans in place should we enter a severe or prolonged drought









Drought Stage	Situation	Yorkshire Water actions	Key message / action promoted to customers
	We are considering which long-term drought options will be most effective and if the situation worsens will start implementation	levels and what/if any restrictions on water usage are in place • We only apply water usage restrictions when absolutely necessary	situation and we will keep customers informed of the situation •
Severe Drought (red status)	Rainfall has remained low and water resources are not showing signs of recovery. We are approaching an emergency situation. We are seeing significant impacts such as fish kills/dry rivers/no water available for abstraction by business or agriculture Temporary use bans and drought permits / orders are still in place In the most sever situation public supply rota cuts may be in place Long term drought options are being implemented or are already in place Water companies are planning to use or are using emergency plans The Government are involved in developing plans for the area to ensure that public health is not threatened and that the environmental consequences are	 In addition to the above; All stakeholders, water companies and agencies are working together to maintain water supply to customers We forecast how the situation may develop over the coming weeks and months and how we can mitigate the impacts We prepare emergency drought orders in case we need to implement them 	 We make customers aware that we are in a severe drought and that it is a serious situation Customer need to ensure they understand what restrictions are in place and adhere to the restrictions Everyone must play their part in helping to conserve water and only use what water they need Customers can receive regular updates and water saving advice on the situation through all media channels We are doing all we can to minimise the impacts and protect public health Please use water for essential use only. There is a realistic prospect that your water supply may be rationed

Drought Stage	Situation	Yorkshire Water actions	Key message / action promoted to customers
	minimised as much as possible		
Recovering drought (amber status)	Following recent and significant rainfall we're no longer in drought but it can take time for water resources and the environment to recover fully • We are continuing to operate as appropriate for the situation and will manage resources depending on how well reservoir, river and groundwater levels are recovering in individual areas • We cannot forecast when a drought will end, however many droughts end with excessive rainfall and flooding is then possible	 We continue to monitor water resources very closely to track recovery We keep customers updated on what restrictions are still in place We work with other stakeholders to help customers and the environment recover from the drought We continue enhanced leakage reduction and water efficiency activity to help keep demand low We review the delivery of the Drought Plan and lessons learnt from the drought situation 	 There are plans in place to aid a recovery but it's still important to be careful about the amount of water we use in our homes and businesses Thank you for your efforts to save water and report leaks. It helped, please keep it up It could take xxx amount of time and xxx rainfall to get back to normal. Some restrictions may remain in place until then Droughts can continue to affect your water supply during recovery

Table 9.1: Drought communications during different drought conditions







Communications plan

There are numerous channels of communication available to keep our customers informed. Many of these channels give us direct communication with our customers. Others will require us to work with third parties to deliver messages to a wider audience including inset appointees, National Farmers Union and consumer groups. We will work with retailers on an ongoing basis to ensure appropriate and timely communications for non-household customers in the Yorkshire supply area.

Initially communication channels will be used to raise awareness of low rainfall and encourage customers to use less water. As a drought develops they will be used to keep customers informed of a worsening situation and notify them of any restrictions. The following paragraphs explain how these channels can be used in a drought.

Customers

Written customer communications

Any correspondence sent from us and our contract and service partners will contain key water saving advice/messages. Bills and envelopes posted during a drought will also carry a water saving message.

In the event of water restrictions, customers in affected areas would be sent direct customer communications.

Face to face customer contact

Customer drop-ins, customer service field team presence or roadshows will be organised in local shopping/town centres in key areas that are particularly affected by the drought.

Colleagues would be on-site to answer customer queries, provide advice and distribute free water saving devices. Local customers would be invited to the drop-in by letter, media and social media promotions.

Any customer drop-ins or face to face meetings scheduled in other parts of the business will promote water saving messages and offer water saving devices. For example, we regularly communicate with customers (around 30,000 customers a month) on capital schemes and would include key messages on water saving.

Customer-facing field based staff will be briefed with key messages and given customer literature and water saving devices to distribute to customers at properties where they have an appointment.

We would run an education outreach programme where our education centre guides will visit schools to talk to children about the importance of saving water.

Digital Channels

Website

Water saving devices and advice would be heavily promoted to customers visiting our website via the homepage, cross sell pods and banners throughout the site. A video could be made and featured on the homepage advising how to save water easily.

We would also add new questions into the virtual agent on the website relating to water shortages, droughts and provisions and we would use a similar Q&A document for call centre.

We would need to develop a drought information/advice page on the website which would provide latest information on the situation (updated daily), including where to go if water restrictions are put in place, latest information on water stocks, as well as the areas impacted by drought conditions. Any social media or media activity should be linked back to this page.

Our web chat team would be on hand to provide any advice a customer may need on the developing situation.



If drought control levels were crossed we would potentially look to activate a "dark site", meaning the main focus of the site would switch to promoting advice or restrictions currently in place across the region.

Social Media

Our Twitter, Facebook and any other social media group pages would promote key water saving advice, devices and any other useful videos or messages. To create engagement opportunities, if the time was appropriate, we could run polls and competitions to prompt customers to think about water saving.

Influential bloggers, websites and forums would be sent regular updates on the water stocks and asked to promote water saving messages. Video's featuring water saving advice will be promoted via our social channels and sent to other relevant online platforms/websites.

Interviews with senior business people will be recorded and placed on Facebook, Twitter, websites, forums and blogs informing how we are managing water supplies and how people can help.

We would use Hootsuite, a social media monitoring tool, to monitor conversations across social media and use this platform to respond to customer enquiries. Yorkshire Water's Communications Digital Team and our customer contact centre would be provided with relevant and up to date messages to help them respond to customer enquiries.

Enewsletter

Our existing database of over 300,000 customers would be sent an enewsletter featuring water saving tips and links to special offers on water efficient gadgets. If the situation worsened, further enewsletters would be sent to notify customers of a drought and any restrictions on use.

We would work with the contact centre to gather more email addresses and increase the number of customers we could reach via this channel.

SMS blasting

Text messages would be sent via our blaster service to customers promoting water saving advice or restrictions.

Advertising

Paid for advertising

The current situation and water saving advice would be publicised through digital advertising and pay per click adverts on social media channels and key third party websites. All social media adverts could be geographically targeted to customers in Yorkshire and we could change the message very quickly should the situation worsen.

We would also consider radio, newspaper and billboard advertising, particularly if water use restrictions were in place. In extreme cases of drought, television advertising would be used to communicate a conservation message to as wide an audience as possible.

We would also look to do pre-rolling (advert appears before, after or during a programme being watched online) on relevant websites promoting the messages.

Yorkshire Water Assets

A number of our vans and existing signs at our assets, such as water treatment works, would be branded with water saving messages promoting advice.

Additional signs would be produced and displayed at reservoirs, particularly those affected by the drought.



Customer contact centre

Our Customer Contact Centre (LOOP) staff will be briefed on how to talk to customers calling about water conservation and will be provided with an extensive Q&A document to respond to customer queries. Customer service advisors will also offer free water saving packs to customers.

Key conservation messages will be recorded to play to customers when on 'hold'.

As the situation worsened we will would work with the contact centre to determine whether proactive calls to customers were appropriate.

Media Activity

Pro-active media activity

Media will be sent a weekly updates on the current water supply situation. Interviews will be set up with environment/consumer correspondents across regional media channels to explain how we are managing water supplies and how customers can save water.

Media features would be developed to look at educating customers about how water is captured, the different sources of supply we use, how we work hard to get it to customers' homes from our treatment works and how they can play their part in conserving it.

Features will also be developed to show customers what we are doing to conserve water for example, they could spend a day with a leakage technician.

Localised stories will be prepared and targeted at the relevant media, focusing on local water supplies. Case studies will be developed of people who have changed their water saving habits and as a result are now using less water – these will be used to generate advice pieces in local media.

Competitions will be run with the local media, and the prizes related to water conservation e.g. water efficient kitchen appliances.

Reactive media activity

The Yorkshire Water Media Relations team will be available 24 hours a day, seven days a week to respond to media enquiries. Relevant spokespeople will be identified and trained from across the business to take part in TV or radio interviews. Comments within social media arenas like Facebook, Twitter, forums, blogs and websites will be responded to where it is felt to be appropriate.

Key Stakeholders

We will keep all key local and national stakeholders updated on the latest situation with tailored communications to ensure they have the information most relevant to them. As well as feeding information to stakeholders, we will ensure our communications promote two-way dialogue and stakeholders have the opportunity to ask questions and feed their comments into our plans for dealing with drought.

Yorkshire Water Customer Forum

We will share our plans for dealing with drought conditions with the Yorkshire Water Customer Forum and invite their challenge and feedback. We will also test our proposed customer and stakeholder communications plans with the Forum and invite them to help shape our proposals.

Regular email newsletter

We will increase the frequency of our existing regular email newsletter to stakeholders (including politicians, regulators and NGOs) to provide updates on the latest situation and the action we are taking. The content of the newsletter will be adapted to ensure it is relevant to the audience, for example by providing local advice and information to MPs and Councillors and a more regional position to key national stakeholders.

All newsletters will include links to more information on the website as well as contact details for the Yorkshire Water Public Affairs Team should anyone have any questions or wish to discuss the issues further.

One to one communication

We will bring forward planned meetings arranged through our Stakeholder Contact Programme to ensure key stakeholders have the opportunity to discuss the situation with Yorkshire Water Directors. The Public Affairs Team will offer meetings to other stakeholders who are not part of the Director level contact programme.

The Public Affairs team will also offer visits to our control centre, or key water treatment works for stakeholders to understand how we manage water resources. This will provide an opportunity to give them more detail on the situation and will also act as a media hook for getting across key messages to customers.

Online

In addition to the messages provided by the customer facing Yorkshire Water website and social media channels, we will provide more stakeholder focused information on the Yorkshire Water Public Affairs Twitter account - @ywpublicaffairs and on our Public Affairs web pages yorkshirewater.com/publicaffairs.

Water Saving Resources

Members of Parliament and local councillors will be provided with water saving information to hand out at surgeries, along with information to put on their websites and to issue in their email newsletters. Key NGOs will also be encouraged to share water saving messages with their members through their websites, newsletters and social media channels.

Colleagues

Making our colleagues aware and keeping them up-to-date with the developing situation will be key throughout any dry weather or drought situations. A number of different channels will be used to do this:

Intranet

The Yorkshire Water intranet will be one of the main places where colleagues can find the latest information on the water resources situation. We would post articles, updates, Q&As and videos to update colleagues on the key messages and inform colleagues about what we're doing to manage supplies, what current stock levels are and what key messages they should be giving to customers, friends and family.

Other channels

- Text messages and emails could be sent to all colleagues containing essential information on the situation.
- A 'Hot Topic' briefing could be emailed highlighting the latest need to know information
- Key senior managers and directors could tour the region holding face to face sessions with colleagues on the water resources situation.
- Colleagues who deal directly with customers, particularly face to face, will be briefed and sent specific regular updates so they can answer customer queries. This could be done via email, their local team meetings, or newsletters.

Internal magazine

Our internal magazine, "The Source", is a quarterly publication that, depending on the timing of the water resource situation and how long it lasts, may be used to update colleagues on how we are managing the situation.



Working with other water companies

We will work with neighbouring water companies to develop joint communications for customers and media. This will ensure clear and consistent messaging to maximise understanding of the water resources situation and the actions that our customers) can take to make a difference.

Water UK will provide a coordination role for joint water company planning and communication, particularly if the drought impacts on multiple water companies.

Five neighbouring water companies in the north of England have developed a Water Resources North group. The purpose of Water Resources North is to ensure co-ordination of water resources discussions across the north of England. In the event of a drought the group would be instrumental in facilitating planning and communication for the north of England.

Proposed Communications Schedule

A communication schedule would be agreed in the event of a drought and would be revised as the situation progressed or recovered. Table 9.2 is an example timetable of drought plan communication activities based on the trigger lines described in our Drought Plan.

Feedback and evaluation

As the drought develops our communication campaign will be more effective if we obtain feedback to show us which messages and communication channels customers prefer.

A range of techniques will be used to measure and evaluate the effectiveness of the campaign:

- Response to surveys,
- Website hits
- Digital advertising performance
- Social media engagement
- Feedback from our online community panel
- Requests for water saving devices
- Feedback from customers in affected areas
- Stakeholder feedback
- Media coverage
- Colleague feedback

Trigger	Action
Demand reaches the 75 th percentile, rainfall is below 50% of average or reservoirs cross Environment Agency early warning trigger	Review current water efficiency activities and opportunities to increase customer uptake of free devices
line	Request voluntary reductions using key messages and communication channels.
	Consider joint messages with Environment Agency and other water companies.
Reservoir stocks forecast to be 10 weeks from away from DCL	Prepare adverts for temporary bans on water use. Section 8 gives examples of the type of adverts we would use.



Trigger	Action
Reservoir stocks forecast to be eight weeks from away from DCL	Advertise/consult on temporary bans on water use.
Reservoir stocks 6 weeks away from crossing DCL	Impose temporary bans on water use. Distribute adverts and use communication channels to notify customers
Two weeks after impose temporary use bans	Advertise and start consultation on drought orders and permits. Notices will be published in one or more local newspapers circulating within the affected area and in the London Gazette.
Six weeks after impose temporary use bans	Impose drought orders or permits. Use communication channels to notify interested parties.

Table 9.2: Example communication schedule

Creative marketing material

Below are examples of the types of marketing material we will use during a drought situation. We have demonstrated two levels of creative. In the early stages of a drought situation (developing drought/drought) we will use a less severe message which will be replaced with a more urgent creative if the situation worsens (severe drought).

Figure 9.1: Drought communication example visuals













































